# TOWN AND COUNTRY PLANNING ACT 1990

The Tree Preservation Order DFTPO233, Land Adjacent to The Poplars, Huntley

The Forest of Dean District Council, in exercise of the powers conferred on them by section 198 of the Town and Country Planning Act 1990 make the following Order—

#### 1. Citation

This Order may be cited as The Tree Preservation Order DFTPO233, Land Adjacent to The Poplars, Huntley.

# Interpretation

- 1.1. In this Order "the authority" means the Forest of Dean District Council.
- 1.2. In this Order any reference to a numbered section is a reference to the section so numbered in the Town and Country Planning Act 1990 and any reference to a numbered regulation is a reference to the regulation so numbered in the Town and Country Planning (Tree Preservation) (England) Regulations 2012.

#### 2. Effect

- 2.1. Subject to article 4, this Order takes effect provisionally on the date on which it is made.
- 2.2. Without prejudice to subsection (7) of section 198 (power to make tree preservation orders) or subsection (1) of section 200 (tree preservation orders: Forestry Commissioners) and, subject to the exceptions in regulation 14, no person shall—
  - (a) cut down, top, lop, uproot, wilfully damage, or wilfully destroy; or
  - (b) cause or permit the cutting down, topping, lopping, wilful damage or wilful destruction of any tree specified in the Schedule to this Order except with the written consent of the authority in accordance with regulations 16 and 17, or of the Secretary of State in accordance with regulation 23, and, where such consent is given subject to conditions, in accordance with those conditions.

# 3. Application to trees to be planted pursuant to a condition

In relation to any tree identified in the first column of the Schedule by the letter "C", being a tree to be planted pursuant to a condition imposed under paragraph (a) of section 197 (planning permission to include appropriate provision for preservation and planting of trees), this Order takes effect as from the time when the tree is planted.

# **CONFIRMATION OF ORDER**

This Order was confirmed by the FOREST OF DEAN DISTRICT COUNCIL without modification on the day of

OR

This Order was confirmed by the FOREST OF DEAN DISTRICT COUNCIL, subject to the modifications indicated on the modified Schedule 1, on the 8 day of May 2018 Signed on behalf of the FOREST OF DEAN DISTRICT COUNCIL .... Authorised by the Council to sign in that behalf **DECISION NOT TO CONFIRM ORDER** A decision not to confirm this Order was taken by the FOREST OF DEAN DISTRICT COUNCIL on the Signed on behalf of the FOREST OF DEAN DISTRICT COUNCIL Authorised by the Council to sign in that behalf VARIATION OF ORDER This Order was varied by the FOREST OF DEAN DISTRICT COUNCIL on the by a variation order under reference number day of a copy of which is attached Signed on behalf of the FOREST OF DEAN DISTRICT COUNCIL Authorised by the Council to sign in that behalf **REVOCATION OF ORDER** 

This Order was revoked by the FOREST OF DEAN DISTRICT COUNCIL on the day of


Signed on behalf of the FOREST OF DEAN DISTRICT COUNCIL

Authorised by the Council to sign in that behalf

Dated this 08 day of December 2017

The Common Seal of the FOREST OF DEAN DISTRICT COUNCIL was hereunto

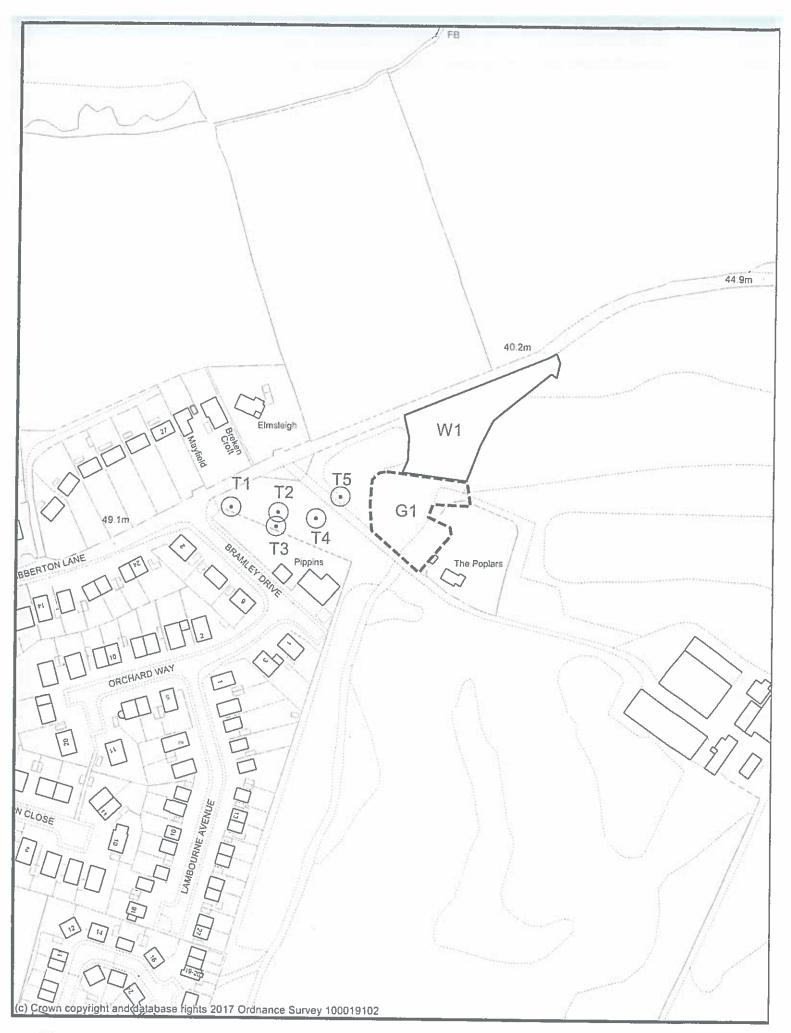
Affixed in the presence of



# SCHEDULE 1 SPECIFICATION OF TREES

# Trees specified individually (Encircled in black on the map)

	(=:::::::::::::::::::::::::::::::::::::	on the map)			
Reference on Map	Description	Situation			
T1	Oak	Adjacent to NW corner of Pippins			
T2	Oak	SO 372631, 219637			
Т3	Oak	Adjacent to NE boundary of Pippins			
T4	Oak	SO 372652, 219634			
T5	Oak	SO 372665, 219645			
Trees specified by reference to an area (within a dotted black line on the map)  Reference on Map Description Situation					
Reference on Map	Description	Situation			
-	-	-			
Groups of trees (within a broken line on the map)					
Reference on map	Description (including nur	mber of Situation trees in the group)			
G1	19 Oak, <del>1 Larch</del>	SO 372702, 219639			
		27			
Woodlands (within a continuous black line on the map)					
Reference on map	Description	Situation			
W1	Oak, Larch and Ash	SO 372732, 219689			





Tree Preservation Order
DFTPO233
Land Adjacent to The Poplars

Scale: 1:2000



# Report for a Tree Preservation Order

# DFTPO233, Land Adjacent to The Poplars, Huntley

### Introduction

A Tree Preservation Order is recommended for one woodland, one group of trees and five individual trees at the former Huntley Golf Course car park, adjacent to The Poplars (see Appendix A – B for TPO plan and photographs). The trees should be referred to as:

W1 -oak, larch, ash

G1 – 19 oak, 1 larch

T1 - oak

T2 - oak

T3 - oak

T4 – oak

T5 - oak

Land adjacent to the Poplars, off Tibberton Lane, Huntley is allocated for housing under AP87 of the Allocations Plan (see Appendix C). A TPO request has been received from Huntley Parish Council.

A number of trees are present on the allocated land, mostly mature oak.

# **Desk Based Assessment**

Allocations Plan Policy AP87 allocates 0.7ha of land adjacent to the Poplars, Huntley off Tibberton Lane for up to 12 dwellings and associated open space. The policy identifies that the site could normally accommodate a greater number of dwellings, however there is substantial tree cover and it is desirable to retain trees on the site in a manner that results in a sustainable and attractive development.

Tibberton Lane runs southwest-northeast past the site to the north. A public right of way runs through the allocation site from Tibberton Lane heading southeast.

#### **Site Based Assessment**

The site is characterised by mature trees and a former parking area.

The majority of the trees are oak, present as individuals and as groups, though larch, ash and pine are also present on the site.

# **Consultation Responses**

A TPO has been requested by Huntley Parish Council, as summarised below:

- The parish council considers the area to be of significant value to the parish due to a number of mature and aesthetically pleasing trees being present around the area

- Not so much specific individual trees but more the grouping of the trees and the visual amenity they provide on the edge of the village

# Discussion

**Visibility:** W1, G1 and T1-T5 are visible from Tibberton Lane and a public right of way, DHU/17/1. They are also visible from Bramley Drive and Orchard Way.

**Individual Impact:** The trees are mature. Some of the trees vary in quality individually. A small number of trees are not recommended for protection, due to their individual value.

**Wider Impact:** The trees are significant mature features along Tibberton Lane and public right of way DHU/17/1, on the edge of the village. They would also contribute to the maturity of any new development on the site.

**Expediency:** The trees are within a site allocated for housing. Whilst policy AP87 identifies the need to retain as many trees as possible and a need to protect the trees to minimise loss in the submission of a planning application, a TPO will help ensure this.

A TPO is considered expedient.

**Conclusion of Discussion:** One woodland area, one group and five individual trees considered to be of high amenity value are recommended for protection. W1 will protect existing and new trees within its boundaries and of a species listed. G1 and T1-T5 will protect existing trees as listed.

# Alternatives to placing a Tree Preservation Order

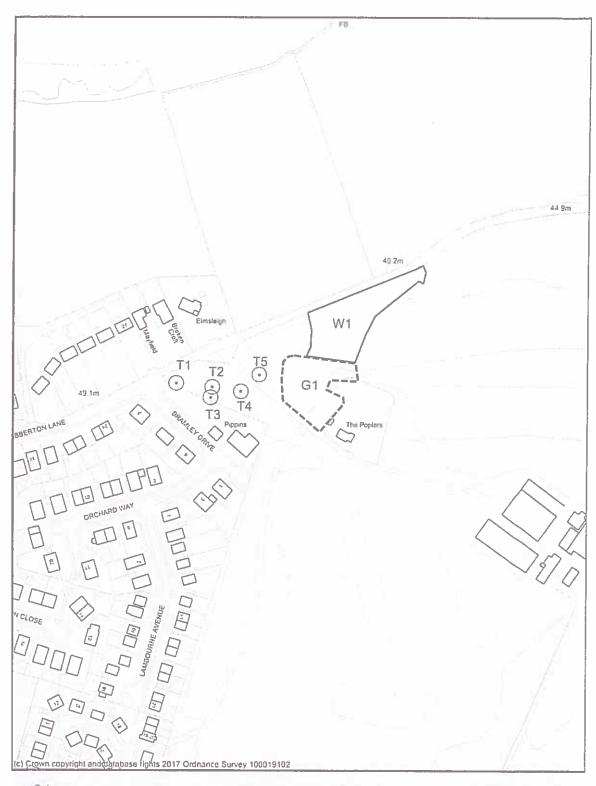
Do nothing. The Council's permission will not be required prior to works to or the removal of trees. A felling license would be required for the removal of larger quantities of timber.

In the event of submission and consent of a planning application on the site, conditions may be imposed to safe guard the trees during construction and include them within a landscaping scheme. These may ensure short term protection of trees within the application site only, upon implementation of permission.

# Recommendation

That provisional 1	Γree Preservation	Order DFTPO233 Lai	nd Adjacent to	The Poplars,
Huntley is made.				•

Signed: Cul		
Printed: CLIVE REYNOLAS		
Agreed / Disegree*:	. Date:	6/12/17





Tree Preservation Order DFTPO233 Land Adjacent to The Poplars


Scale: 1:2000



Appendix B – Photographs



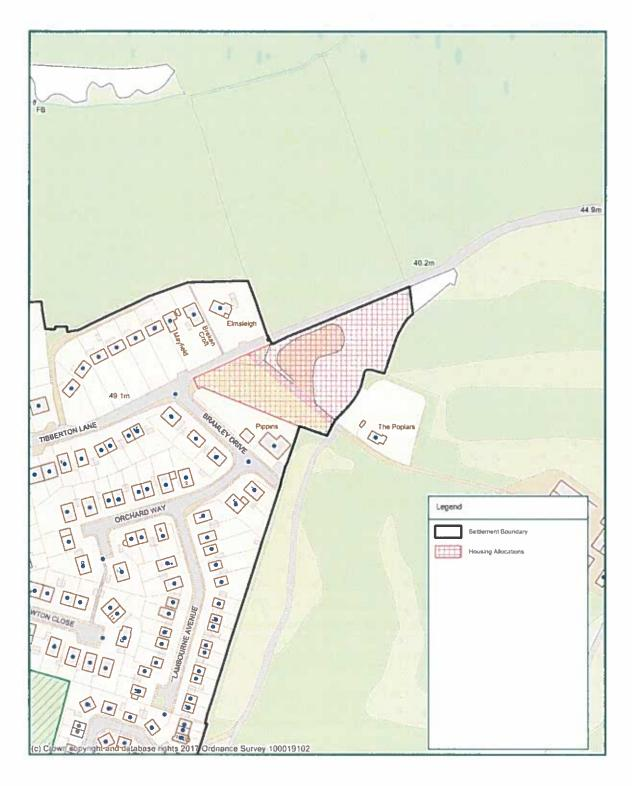














27 November 2017

25 50 metres