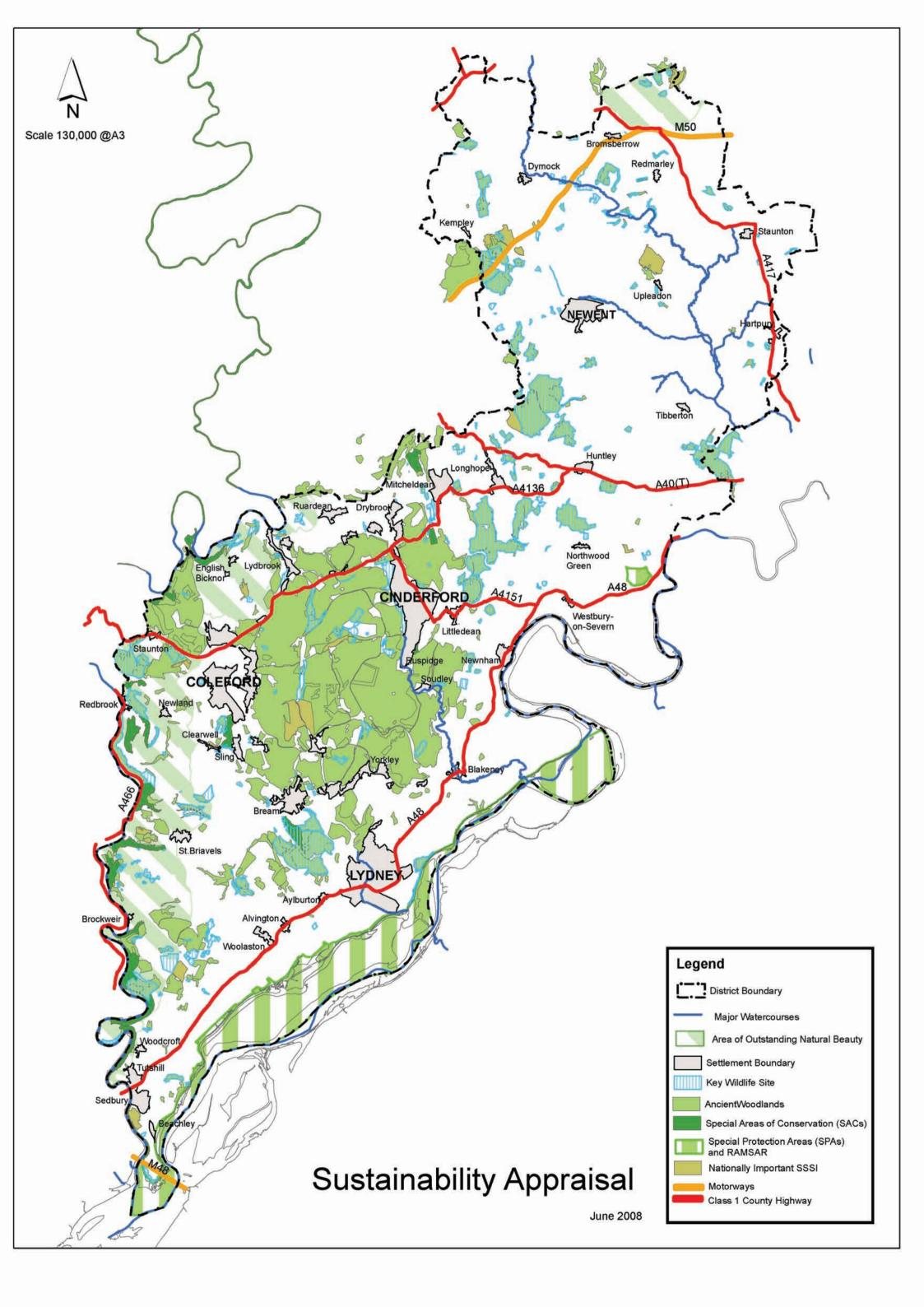
Core Strategy Adopted Version - Sustainability Appraisal Appendix 3b: Baseline (Maps)

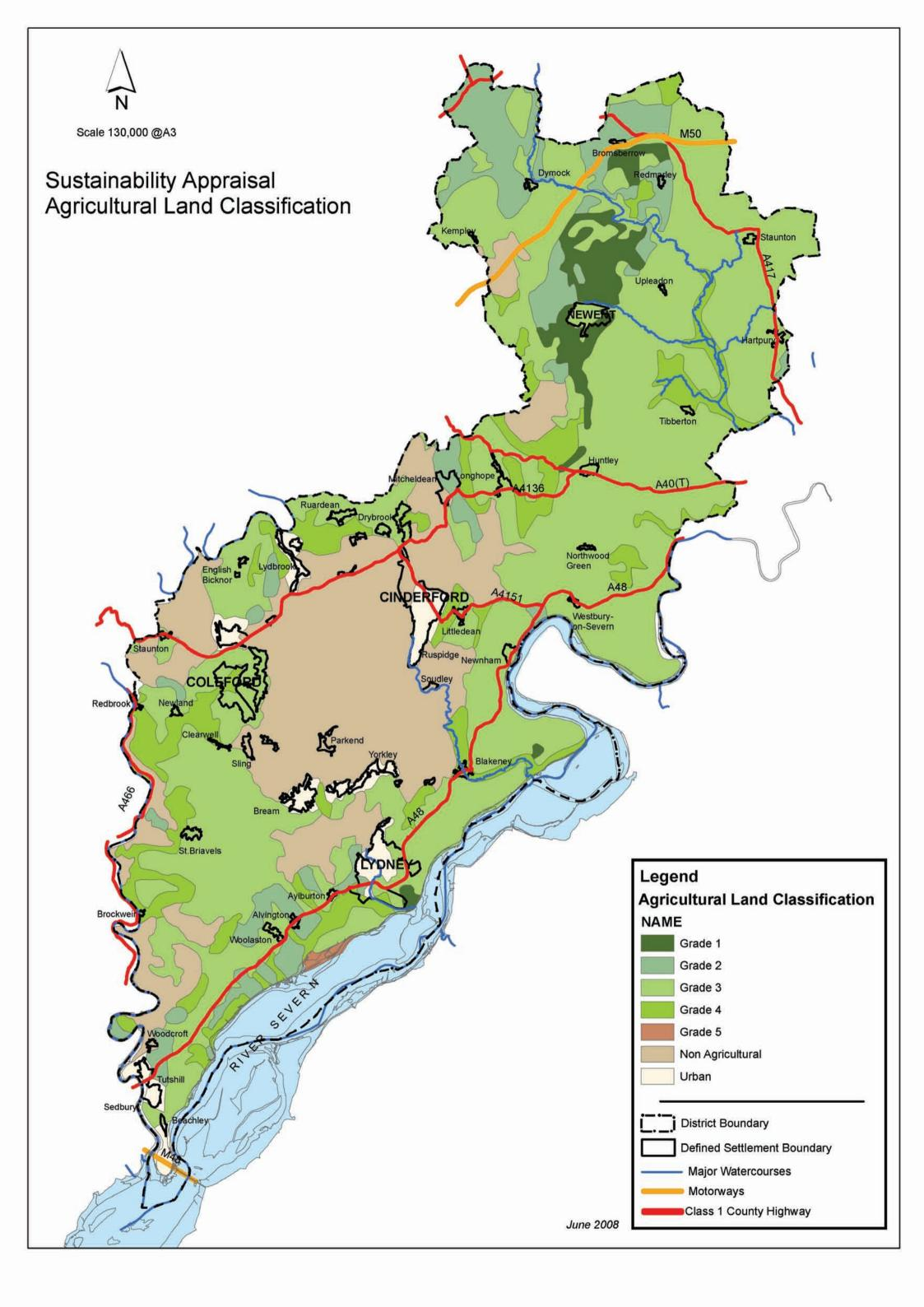
Forest of Dean District Council: 23rd February 2012 (Core Document 2)

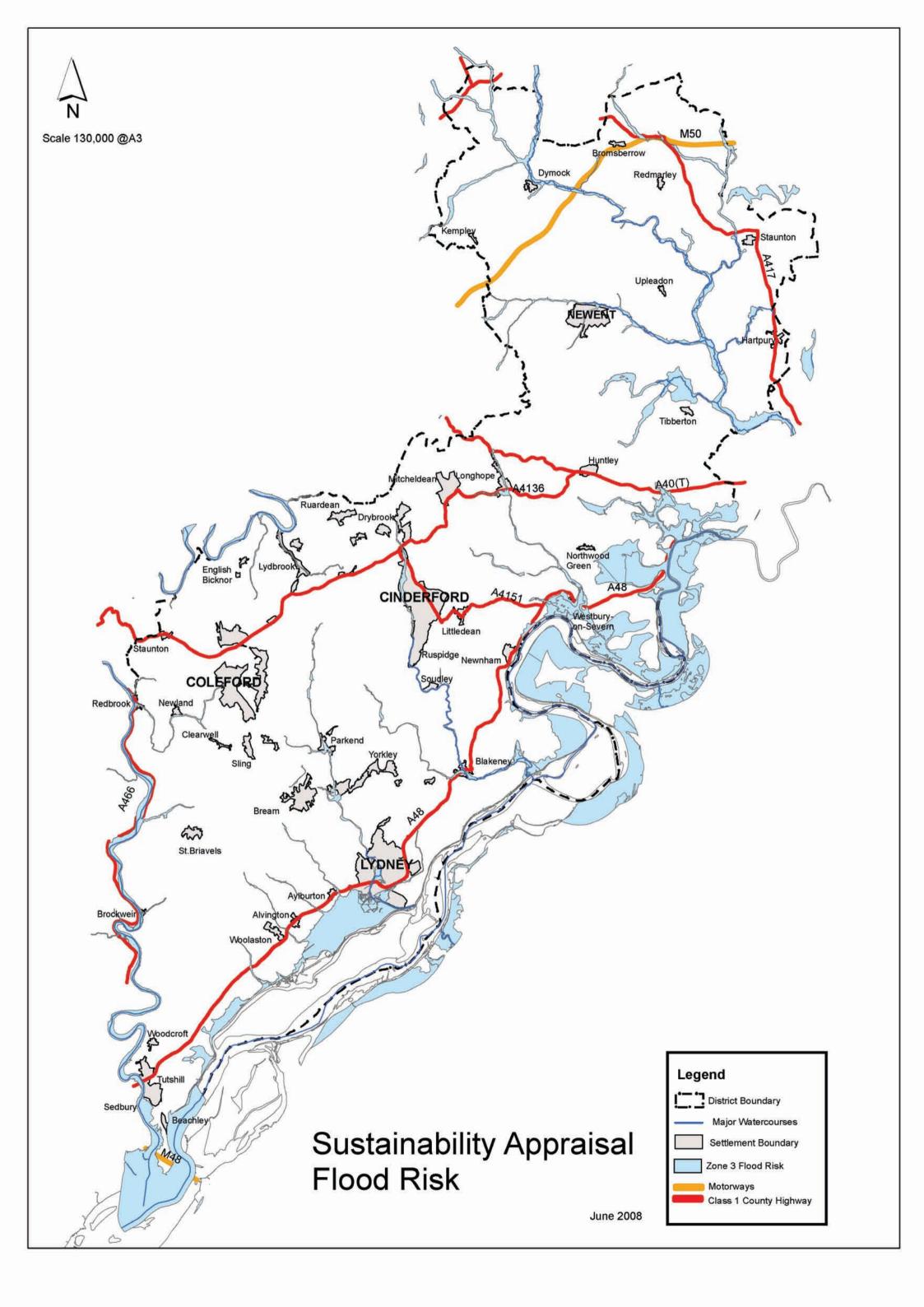
Contents

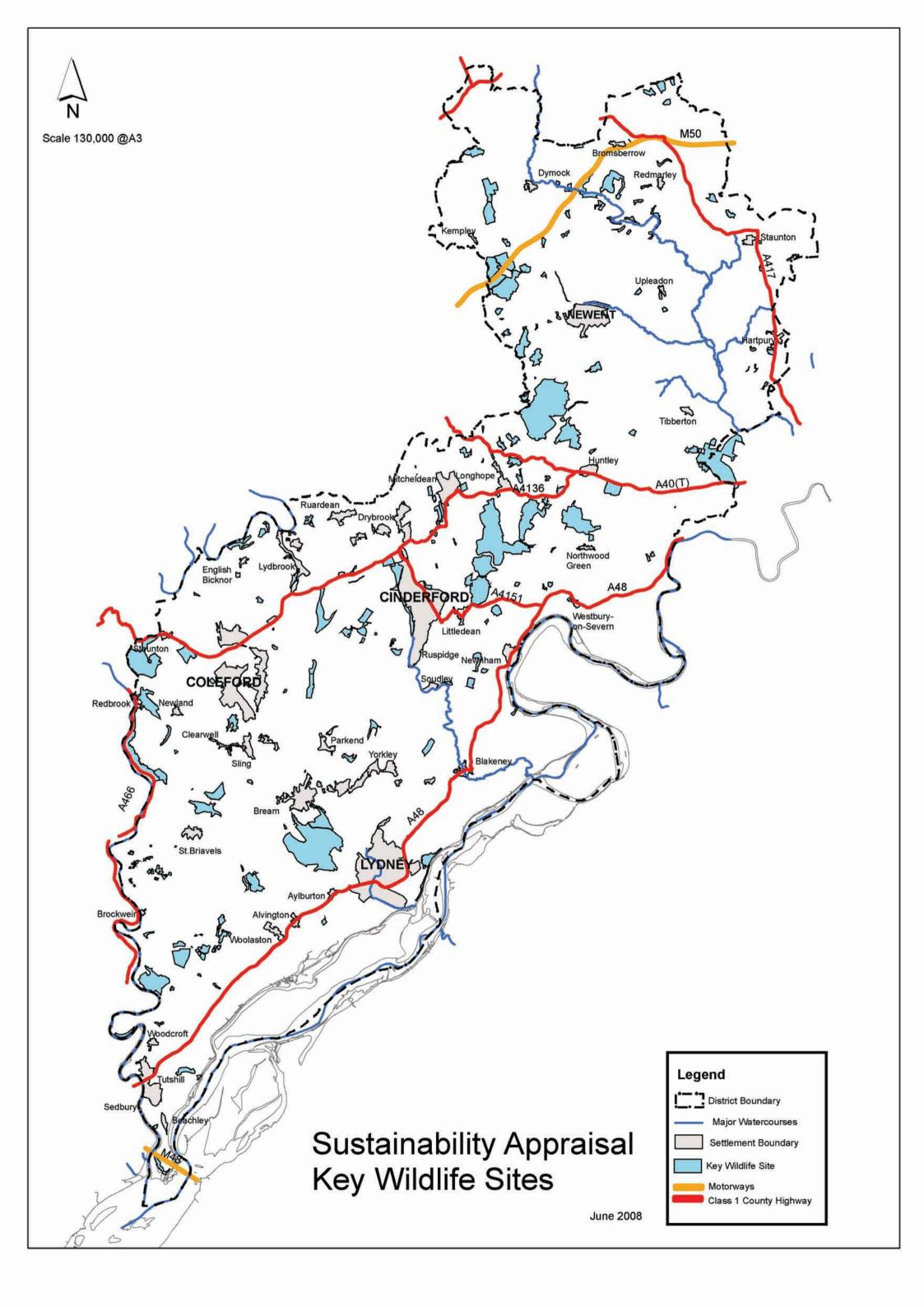
1 Sustainability Appraisal Map	3
2 Sustainability Appraisal: Agricultural Land Classification Map	4
3 Sustainability Appraisal: Flood Risk Map	5
4 Sustainability Appraisal: Key Wildlife Sites Map	6
5 Sustainability Appraisal: Topography Map	7
6 Sustainability Appraisal: Conservation Areas Map	8
7 Sustainability Appraisal: Landscape Character Types Map	9
8 Sustainability Appraisal: Cinderford Map	10
9 Sustainability Appraisal: Coleford Map	11
10 Sustainability Appraisal: Lydney Map	12
11 Sustainability Appraisal: Newent Map	13
12 Sustainability Appraisal: Cinderford Historic Sites Map	14
13 Sustainability Appraisal: Coleford Historic Sites Map	15
14 Sustainability Appraisal: Lydney Historic Sites Map	16
15 Sustainability Appraisal: Newent Historic Sites Map	?

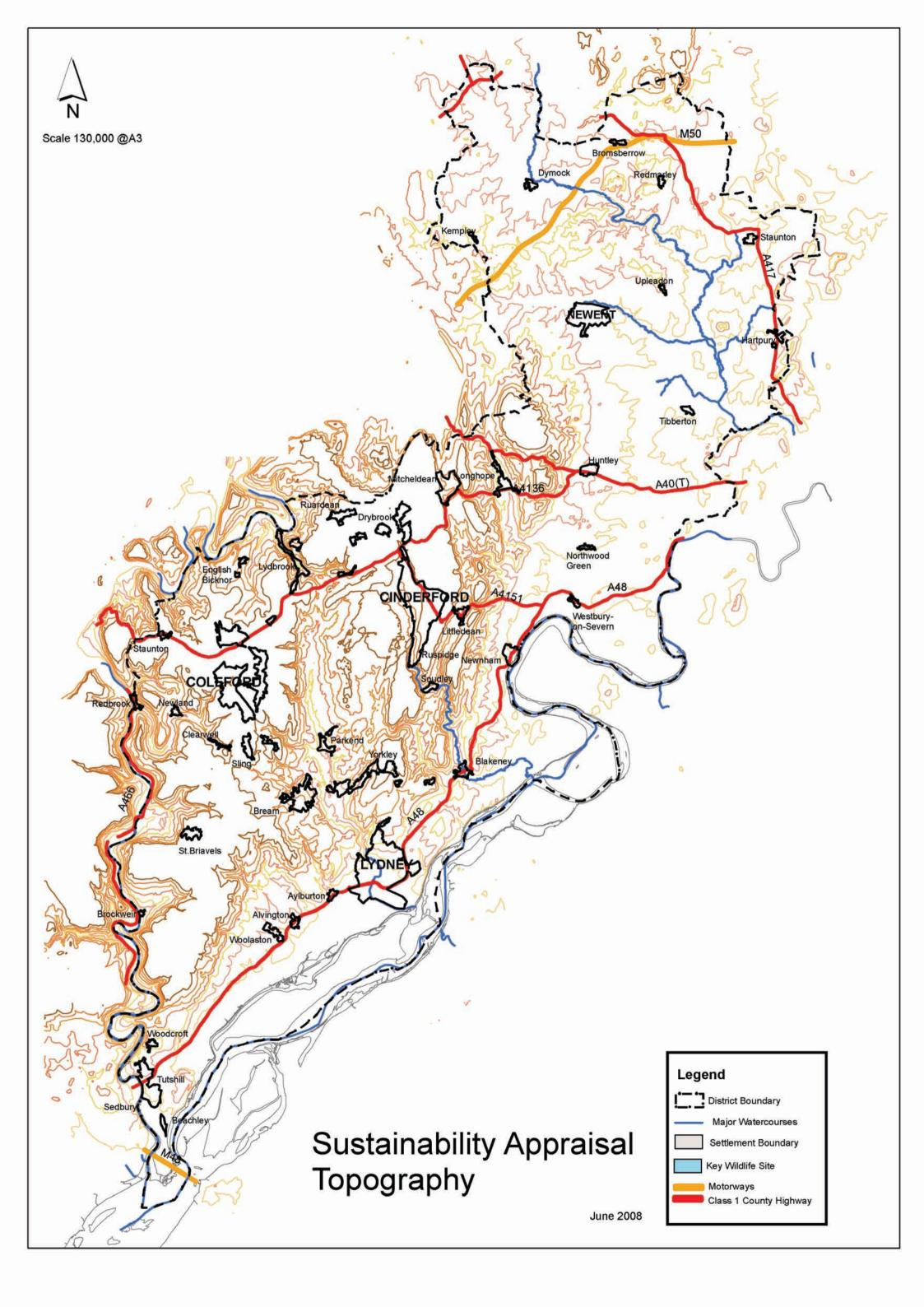
Forest of Dean District Council: 23rd February 2012 (Core Document 2) Core Strategy Adopted Version - Sustainability Appraisal Appendix 3b: Baseline (Maps)

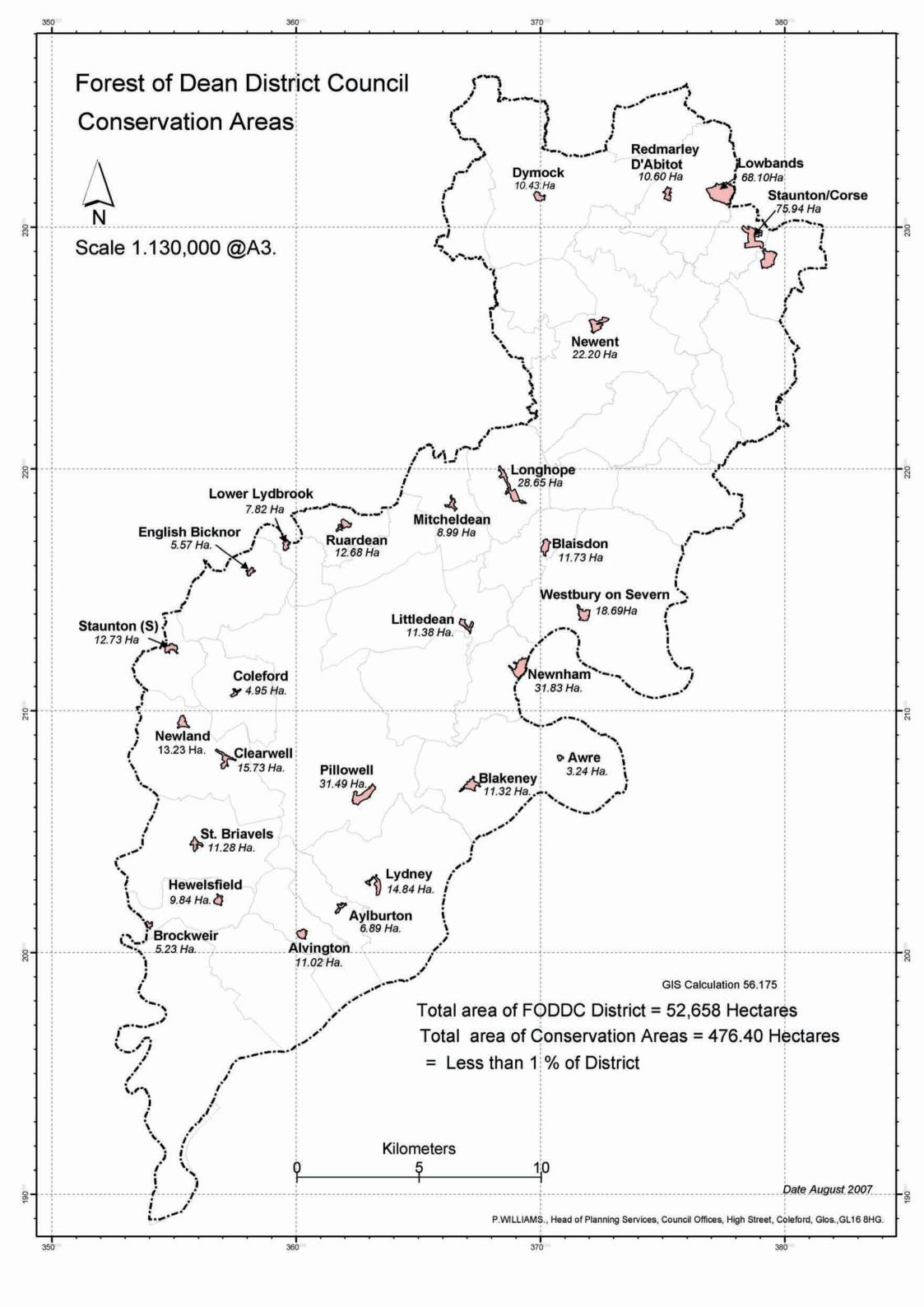


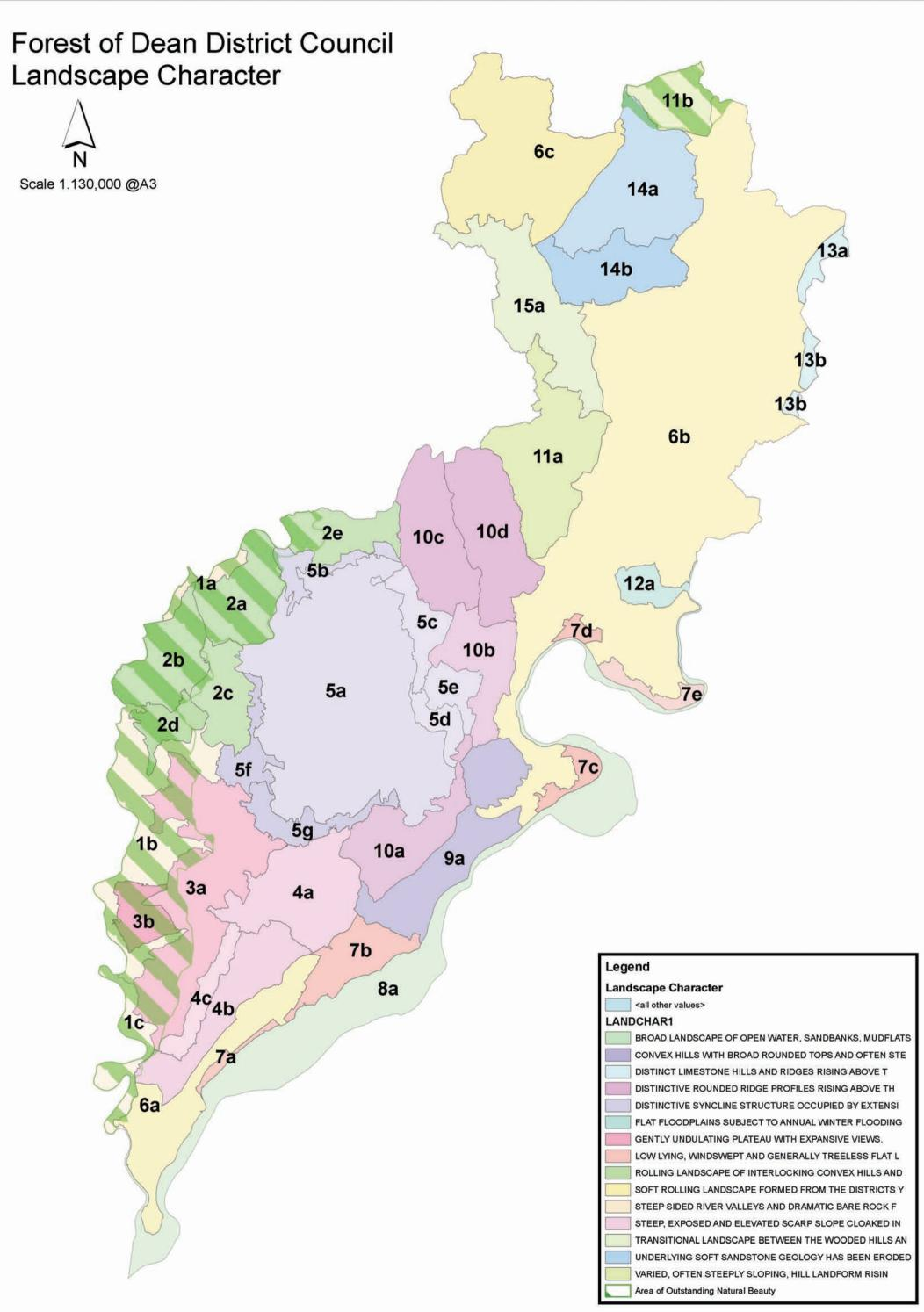


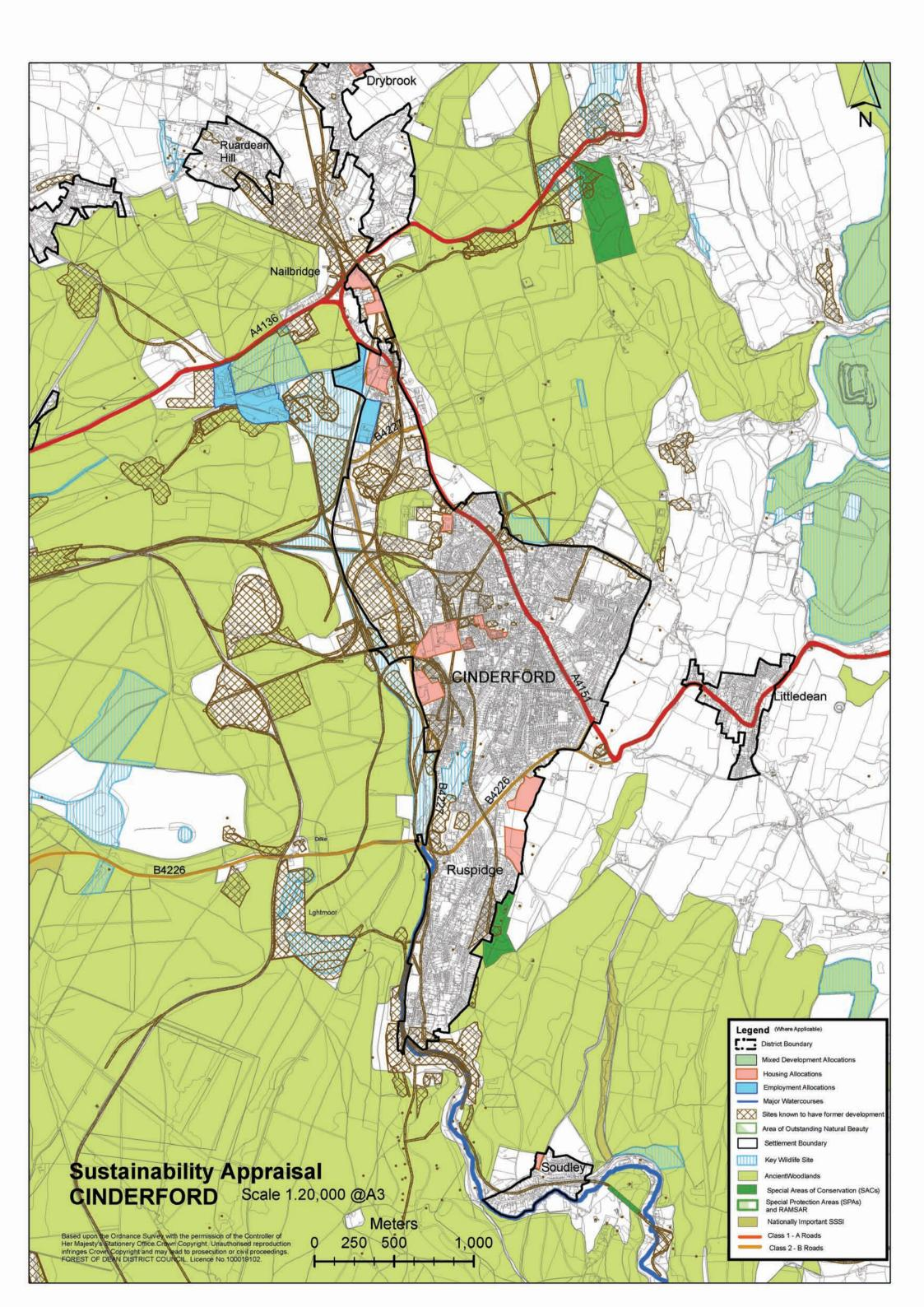


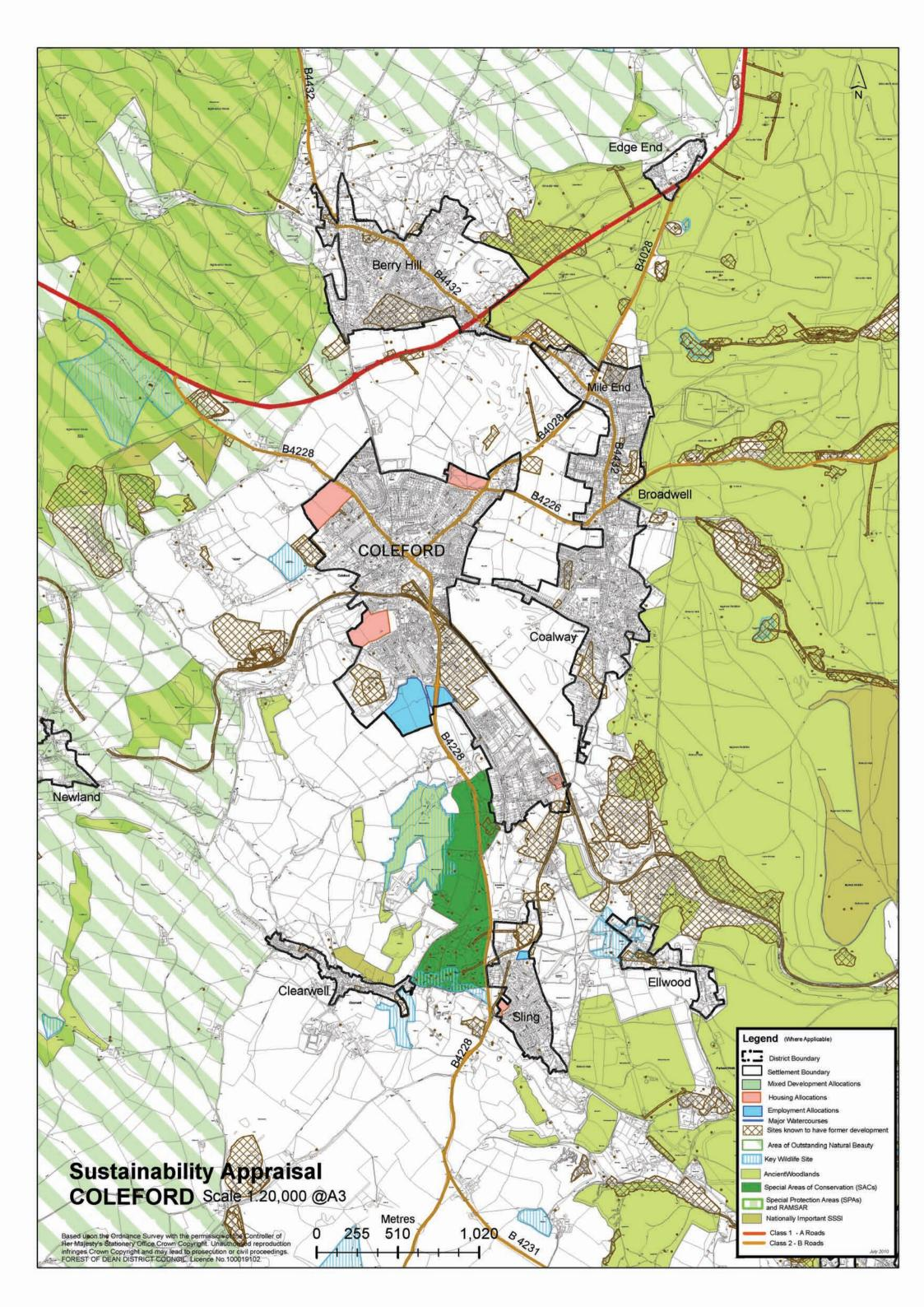


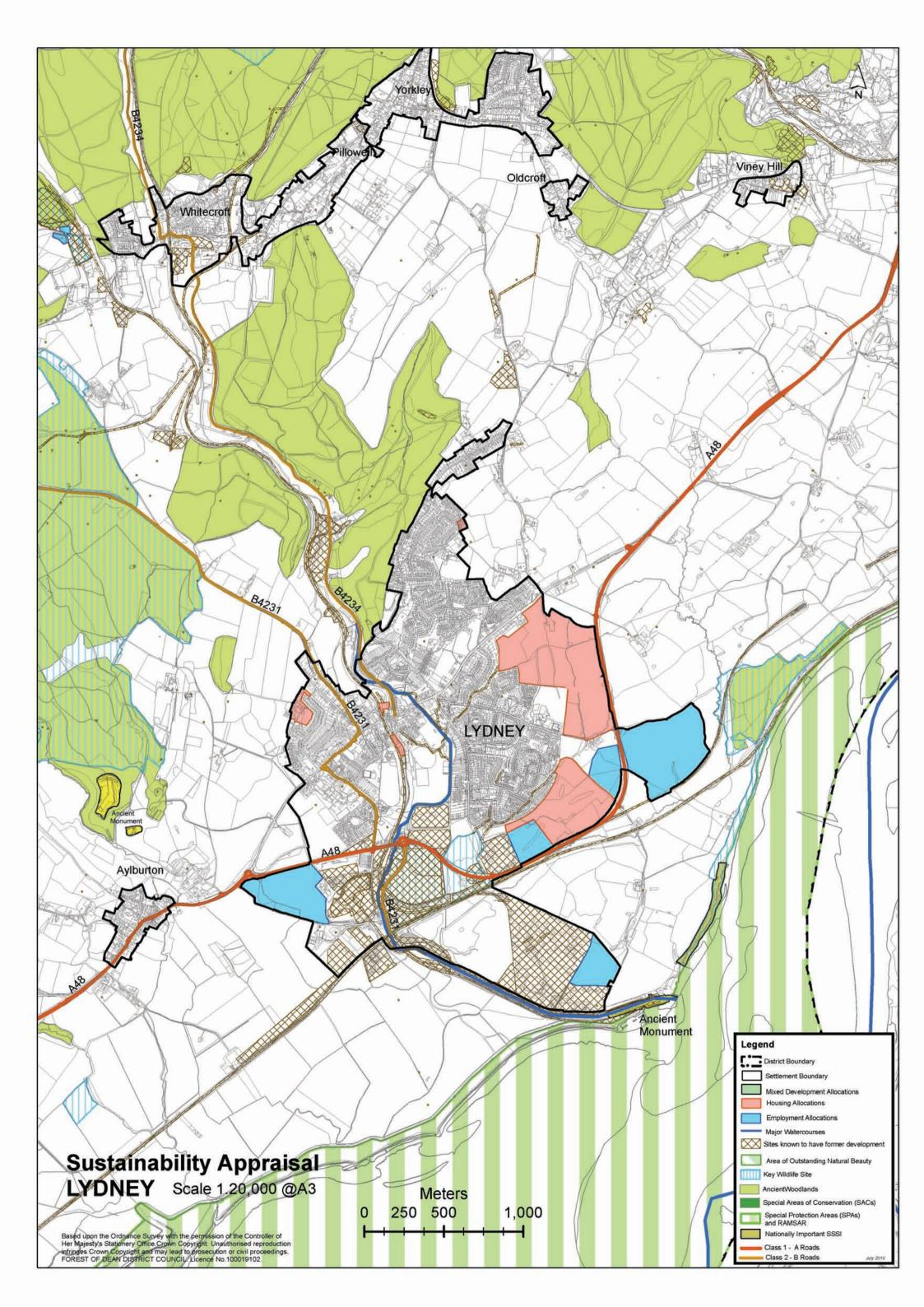


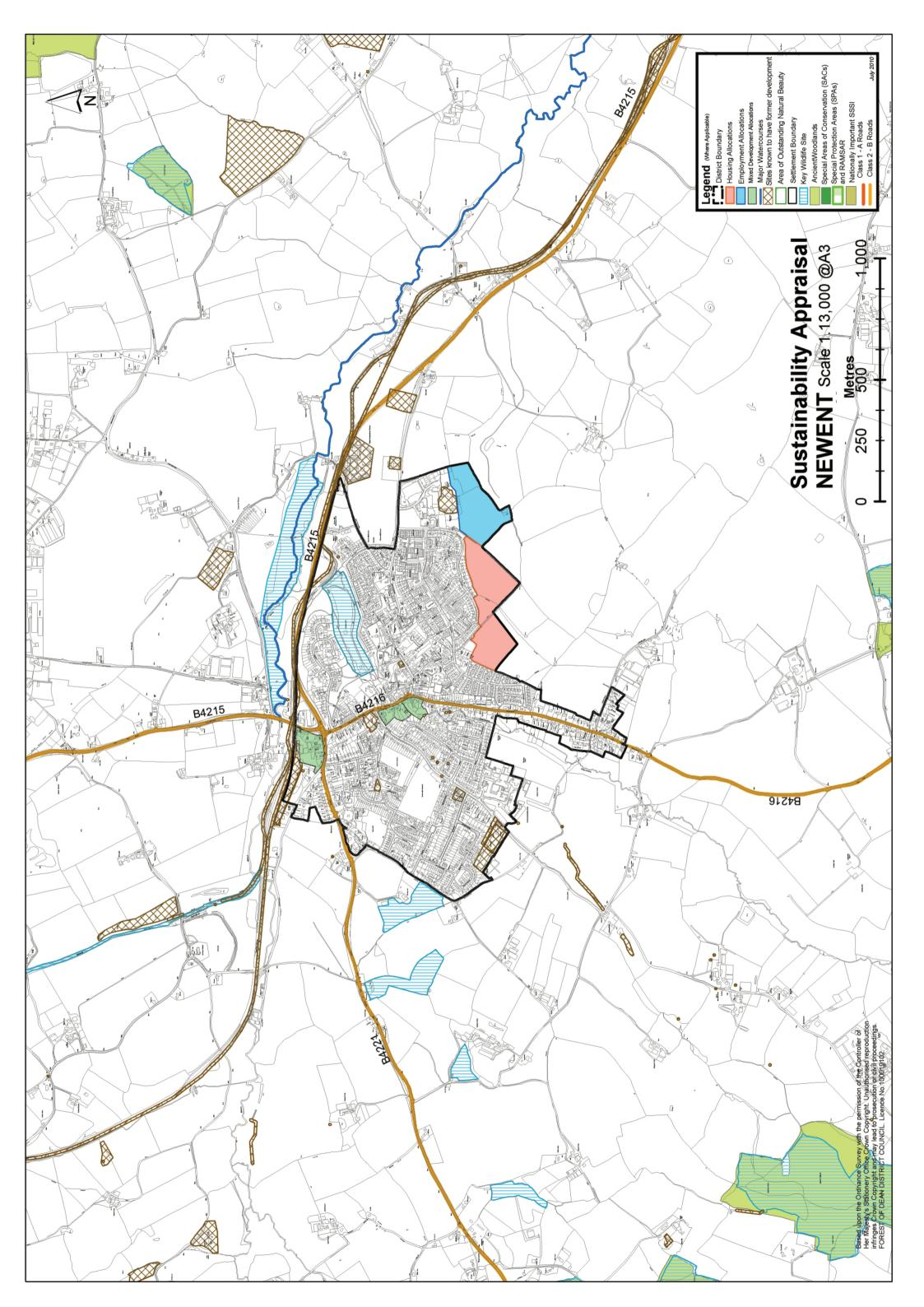


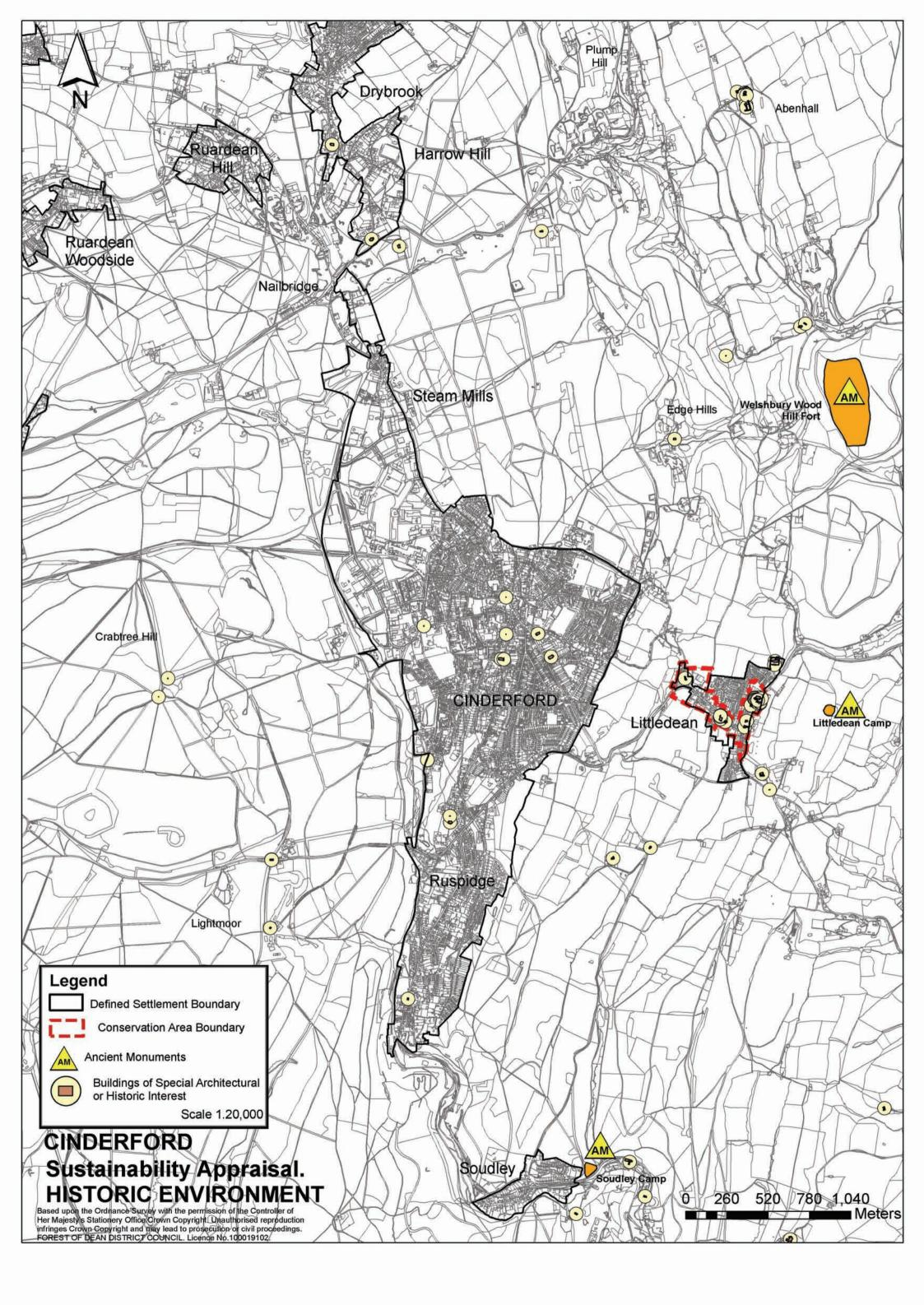


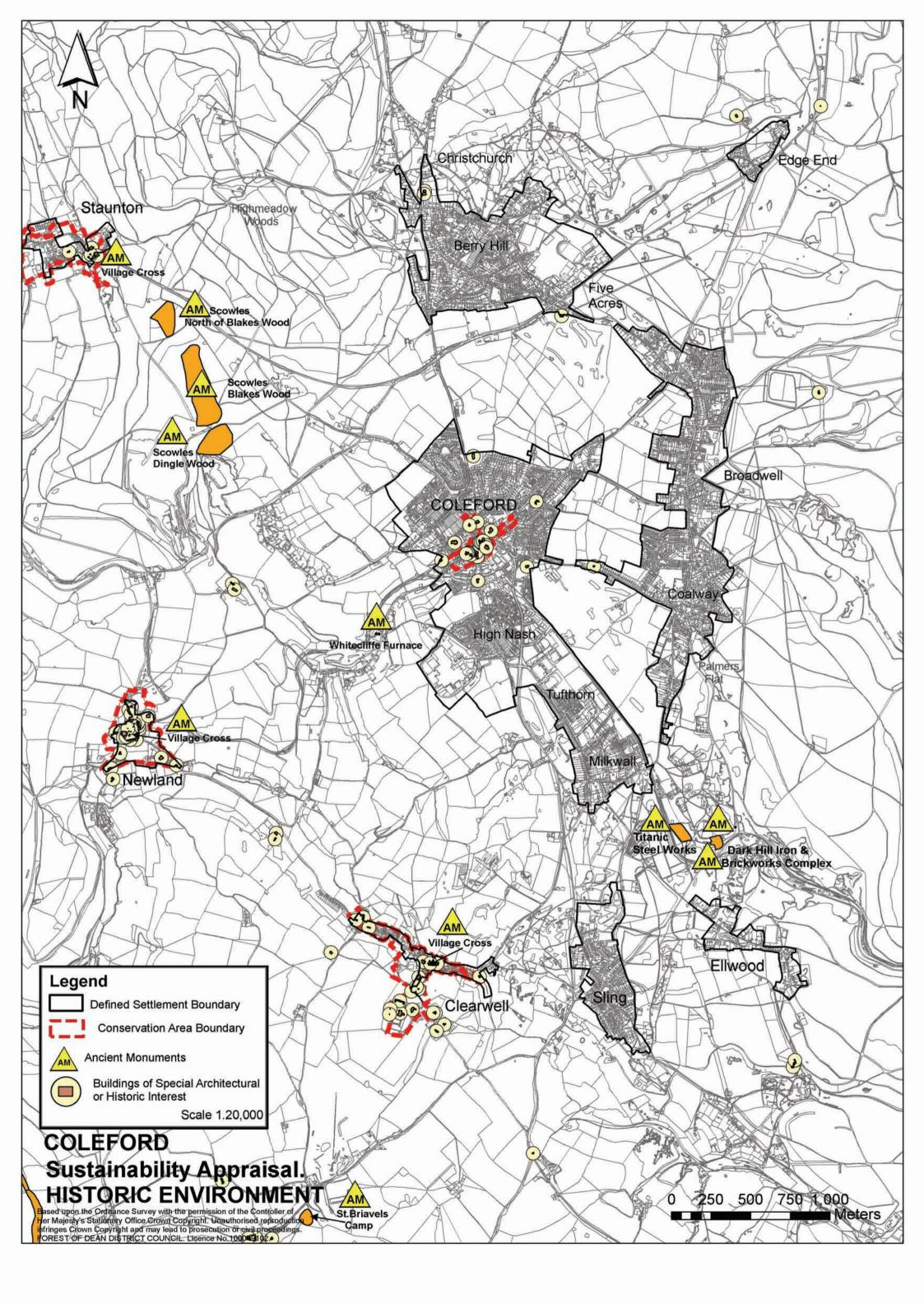


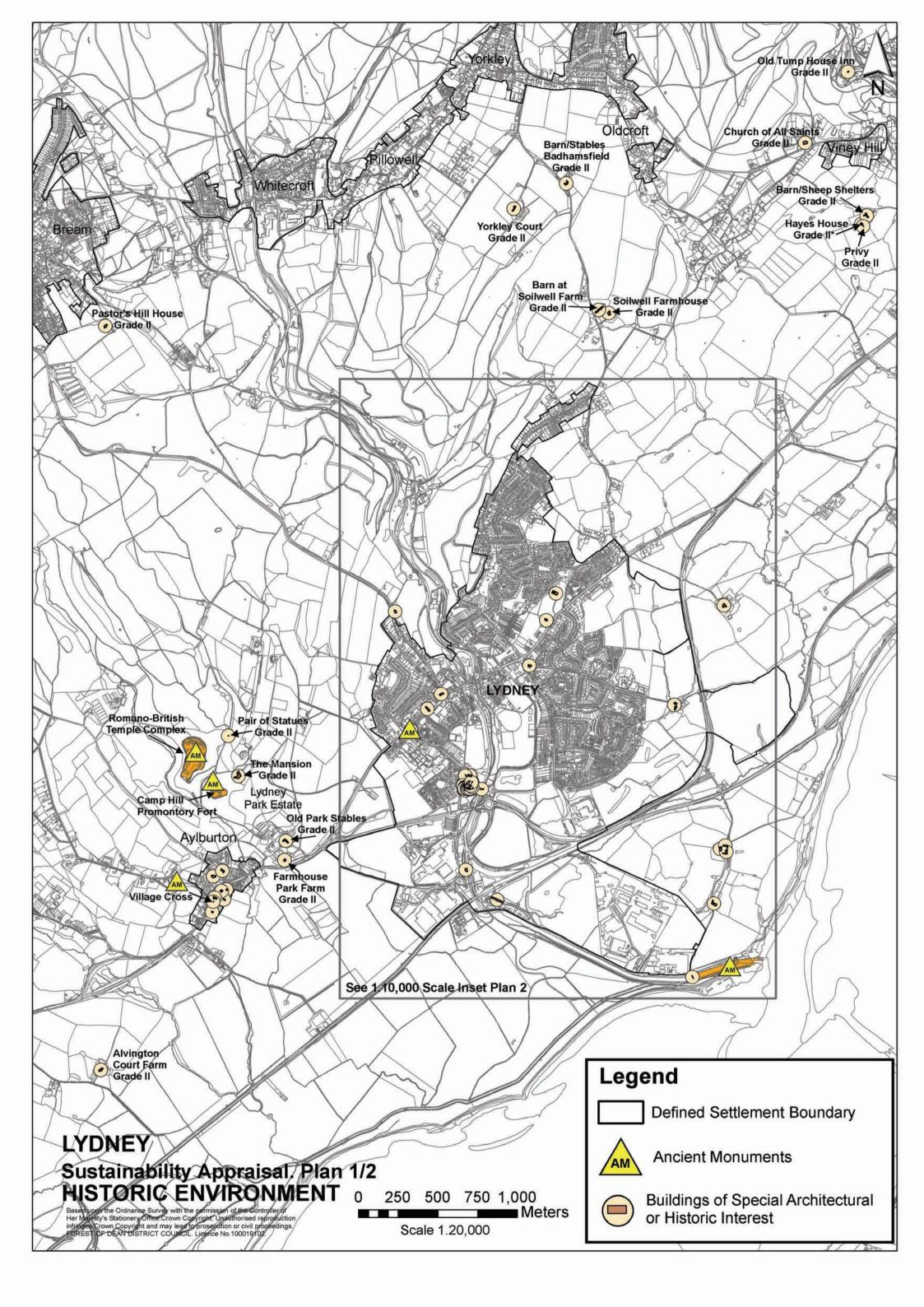


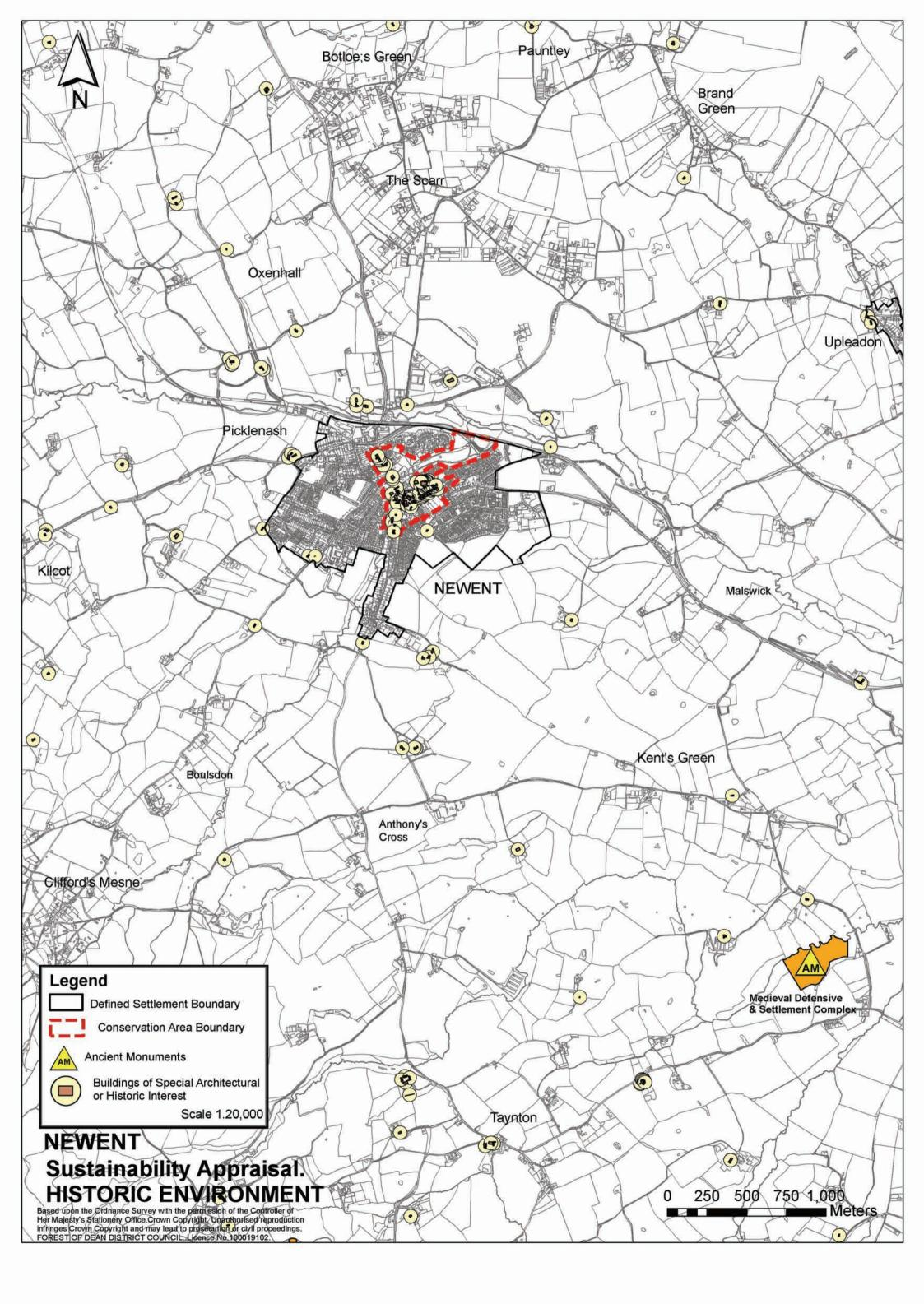












backCover

Core Strategy Adopted Version - Sustainability Appraisal Appendix 3b: Baseline (Maps) Forest of Dean District Council: 23rd February 2012 (Core Document 2)