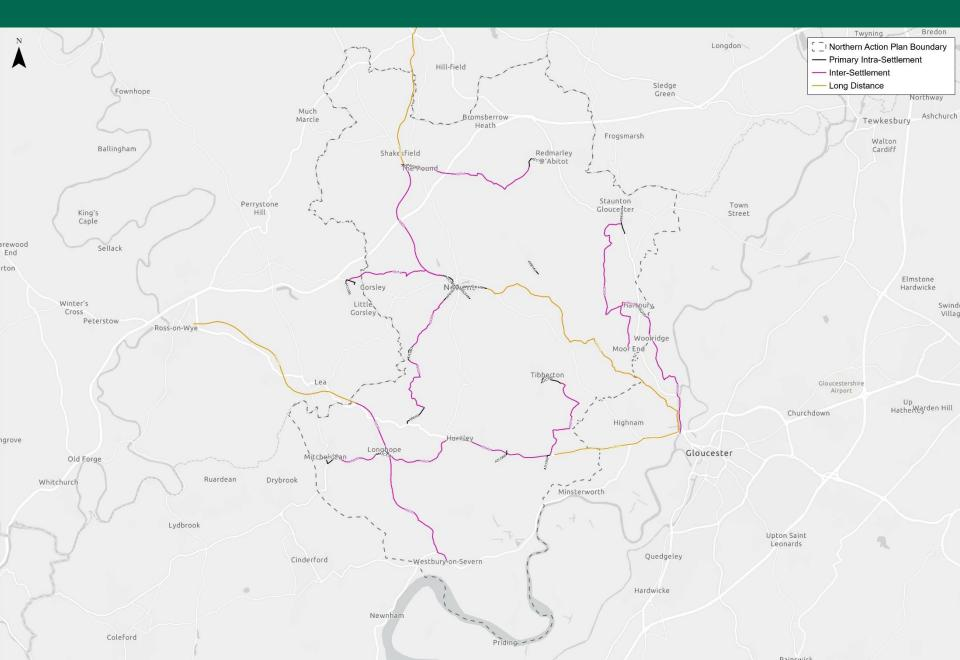
## ACTIVE TRAVEL STRATEGY M & &

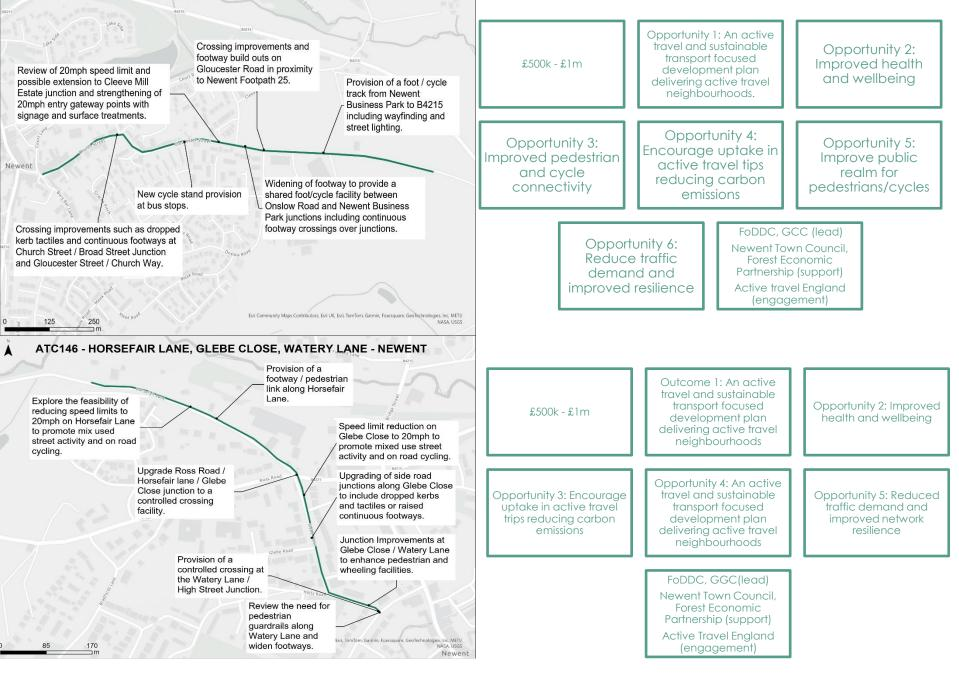
Northern Action Plan | December 2024

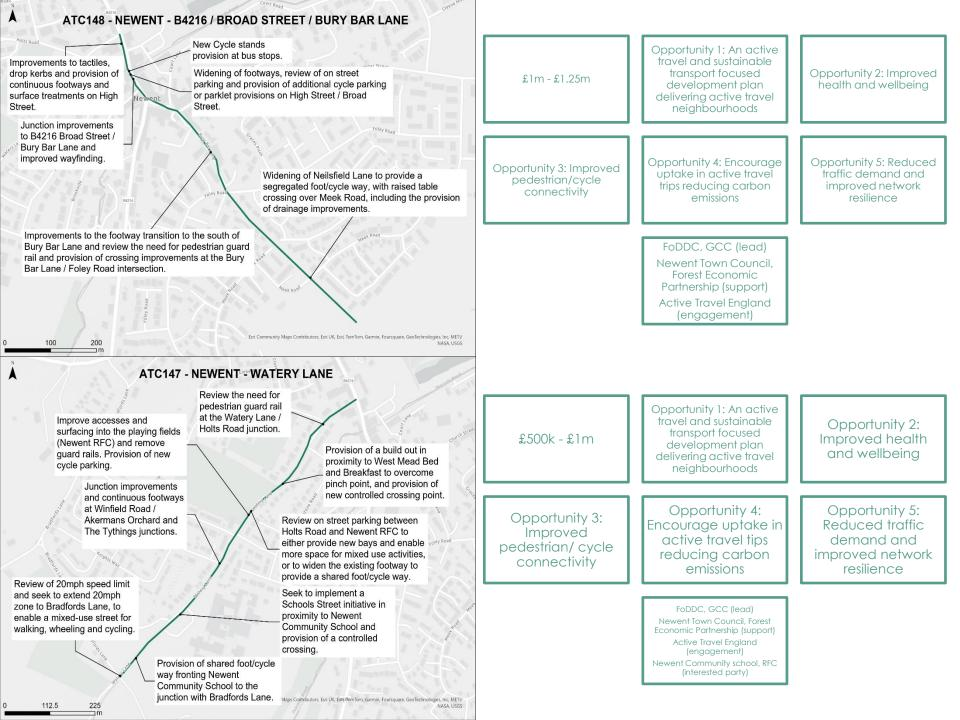


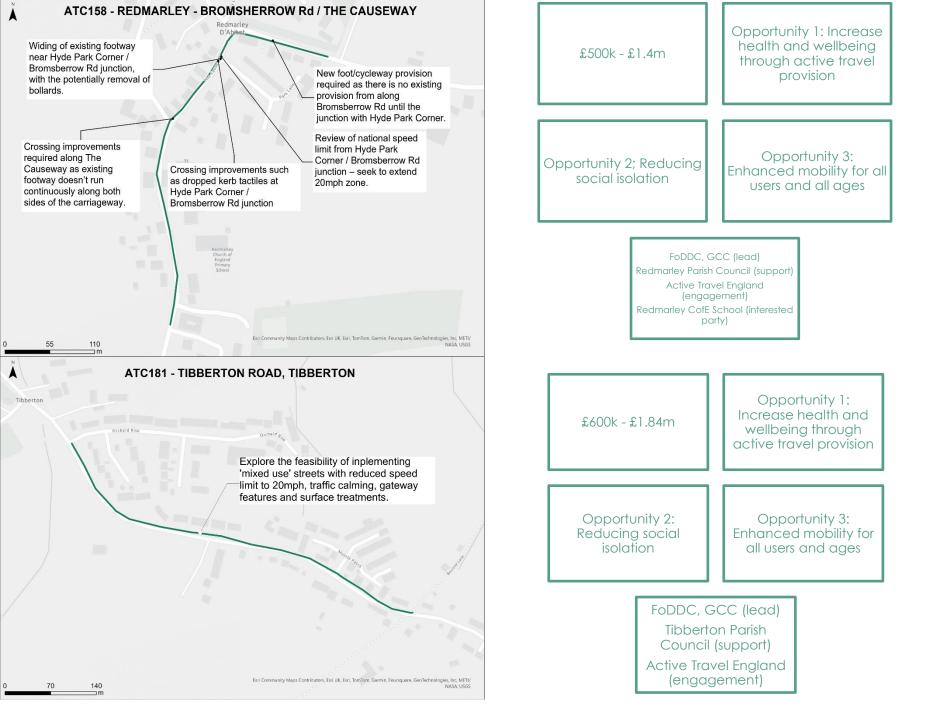
## Northern Action Plan – Network Plan

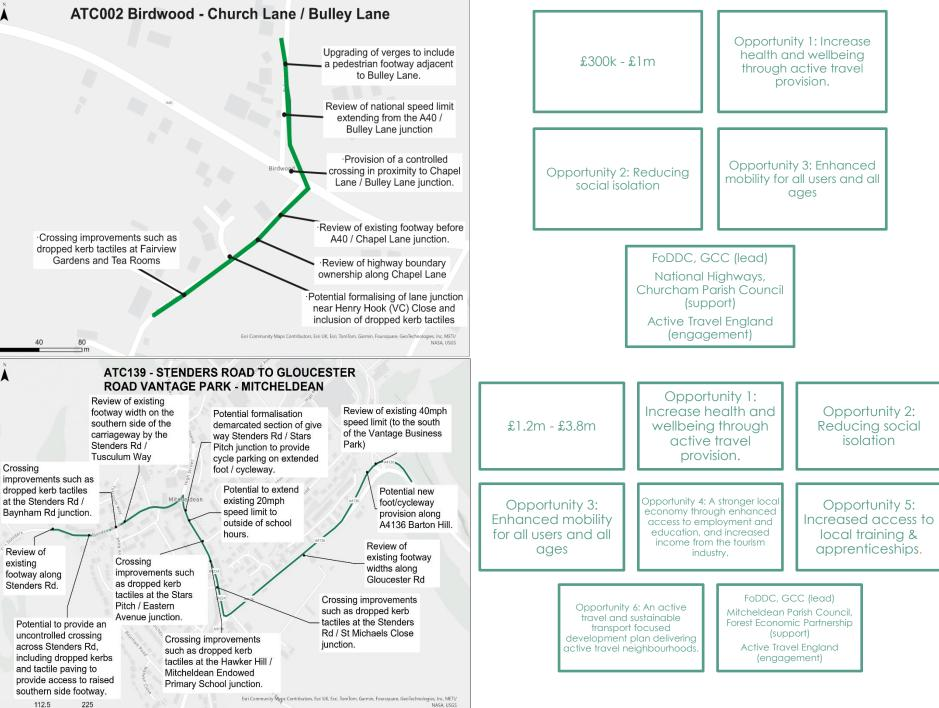


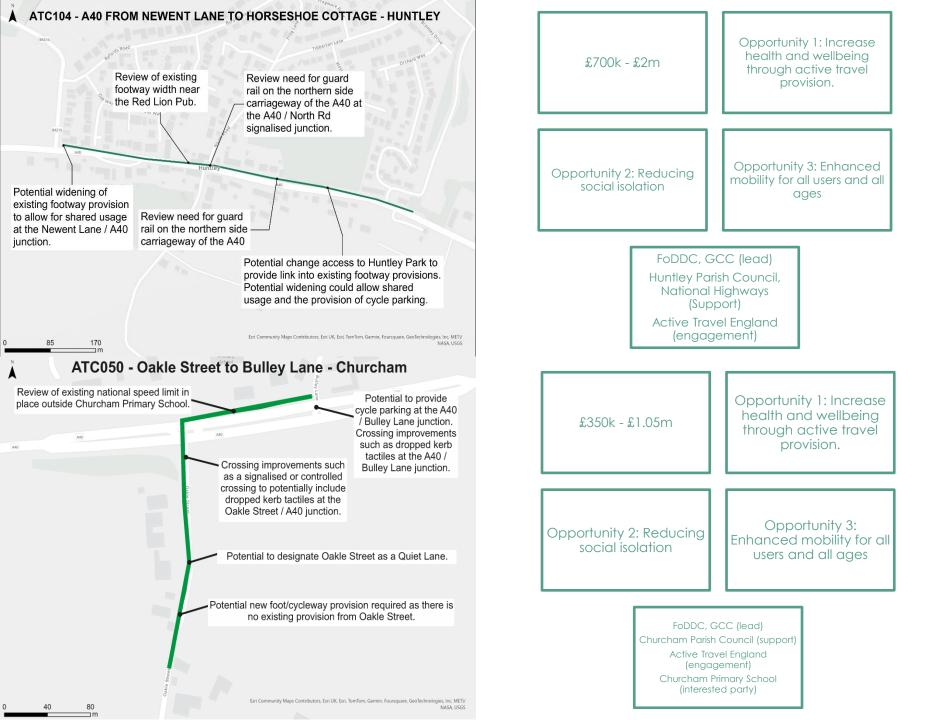
## ATC149 - NEWENT - B4216 / BROAD STREET / BURY BAR LANE

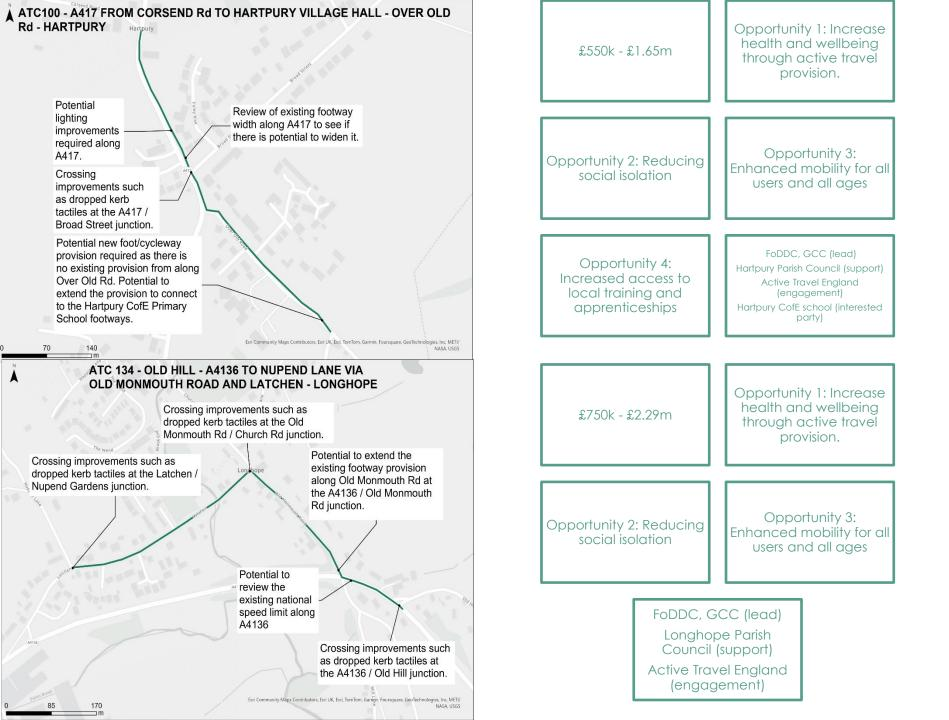


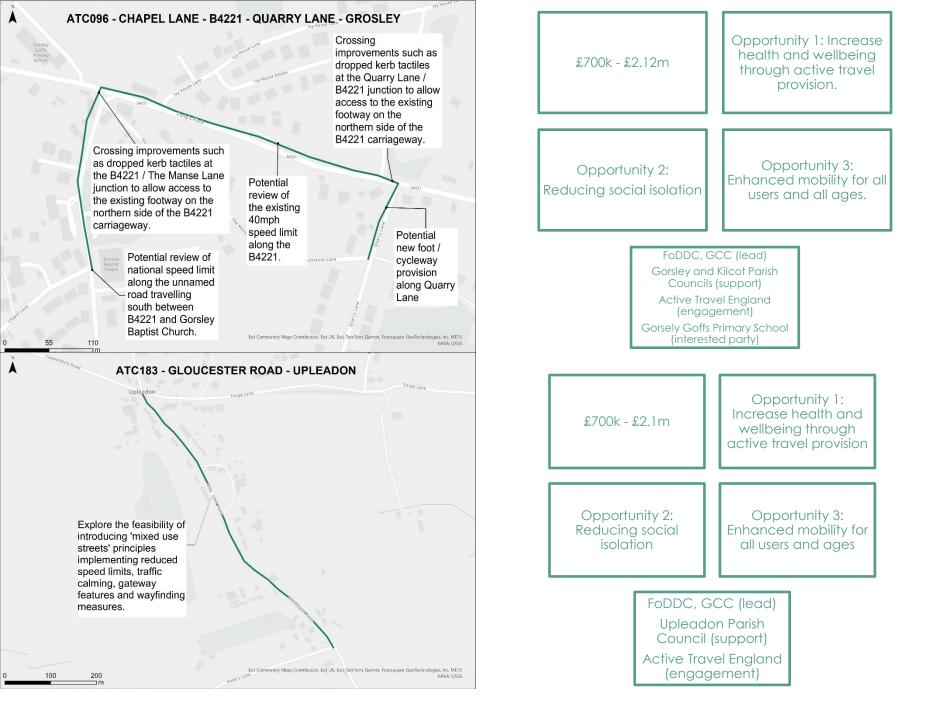


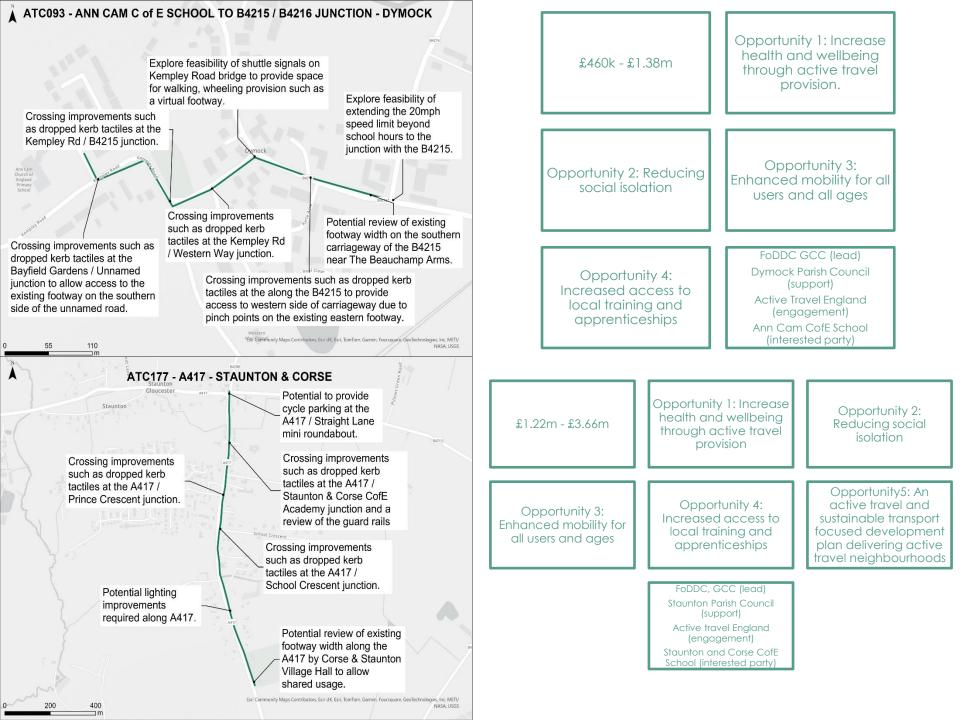


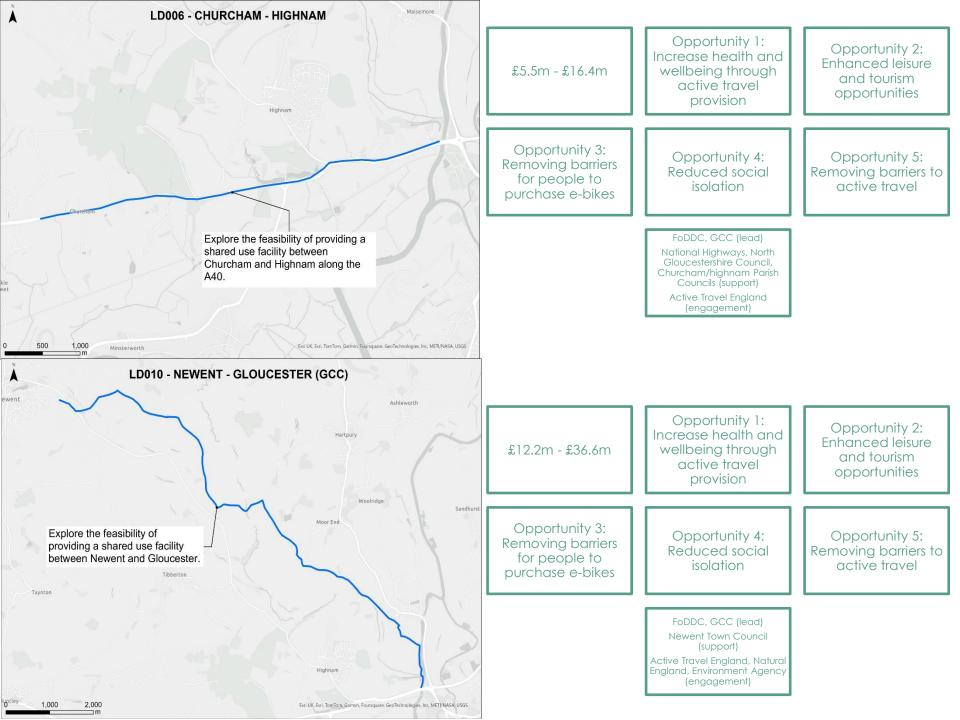


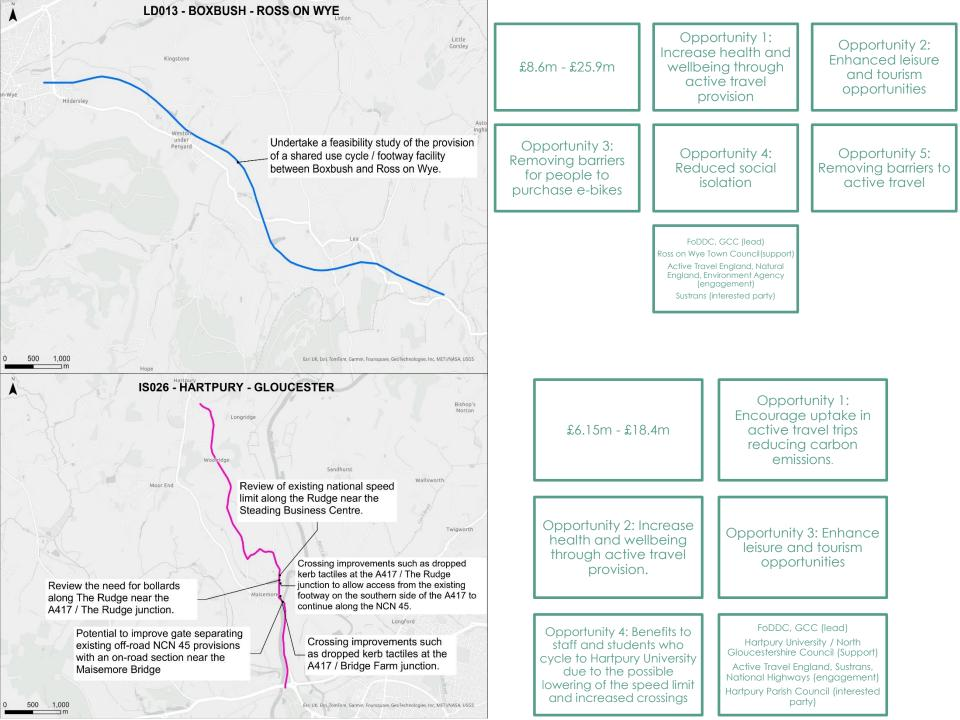


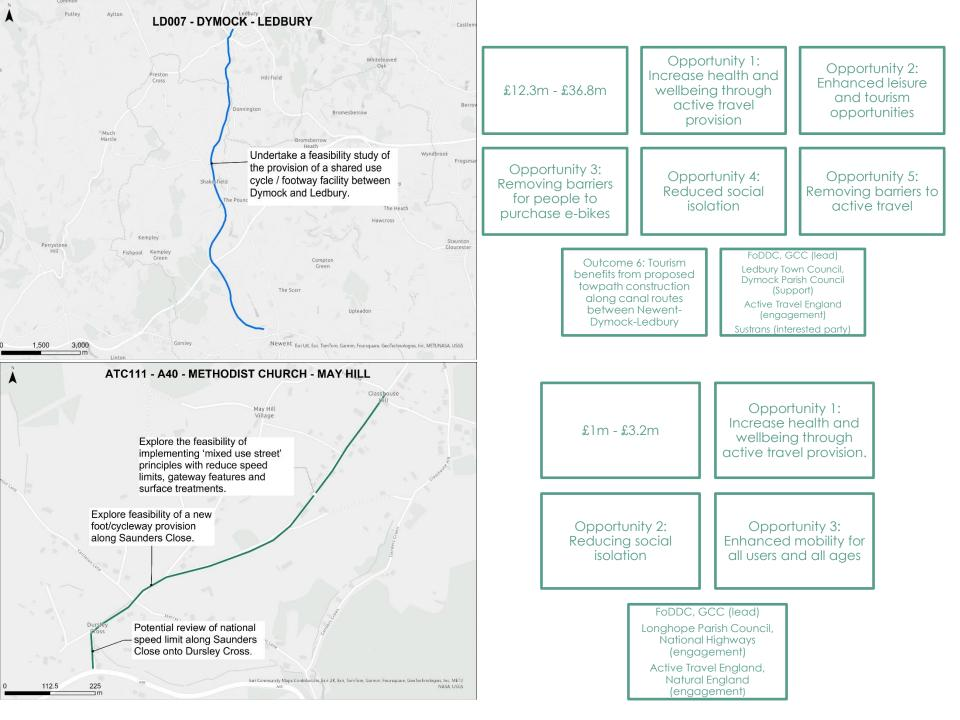


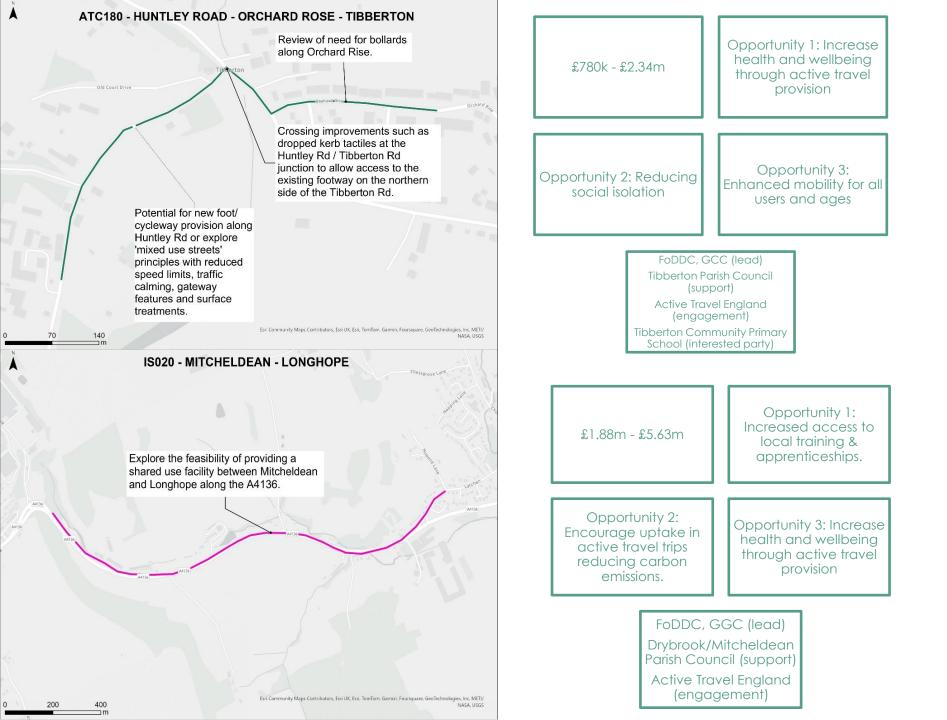


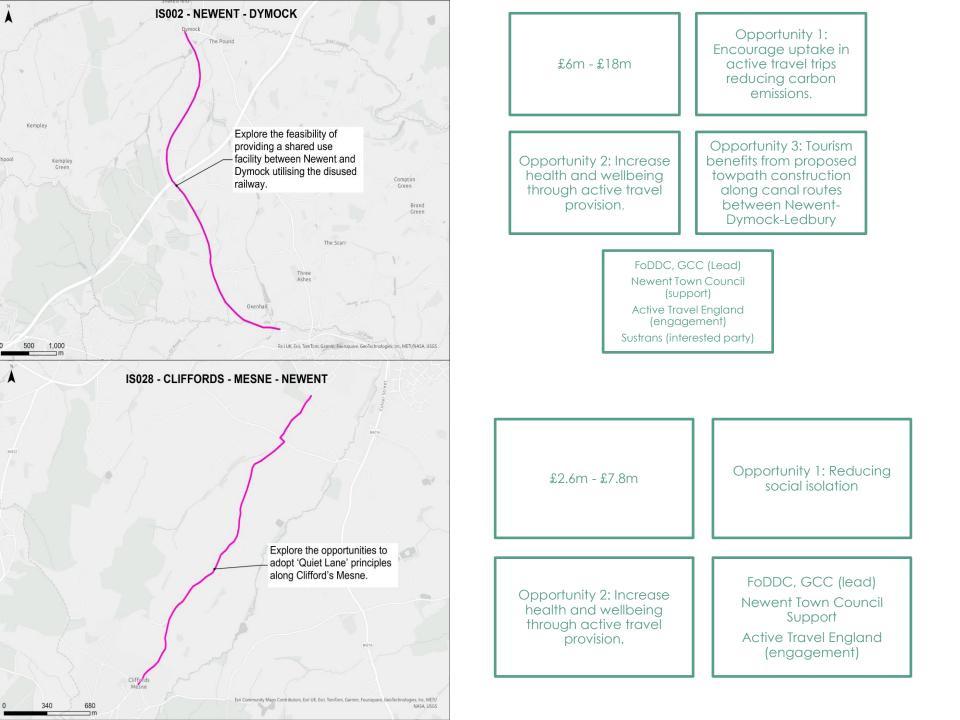


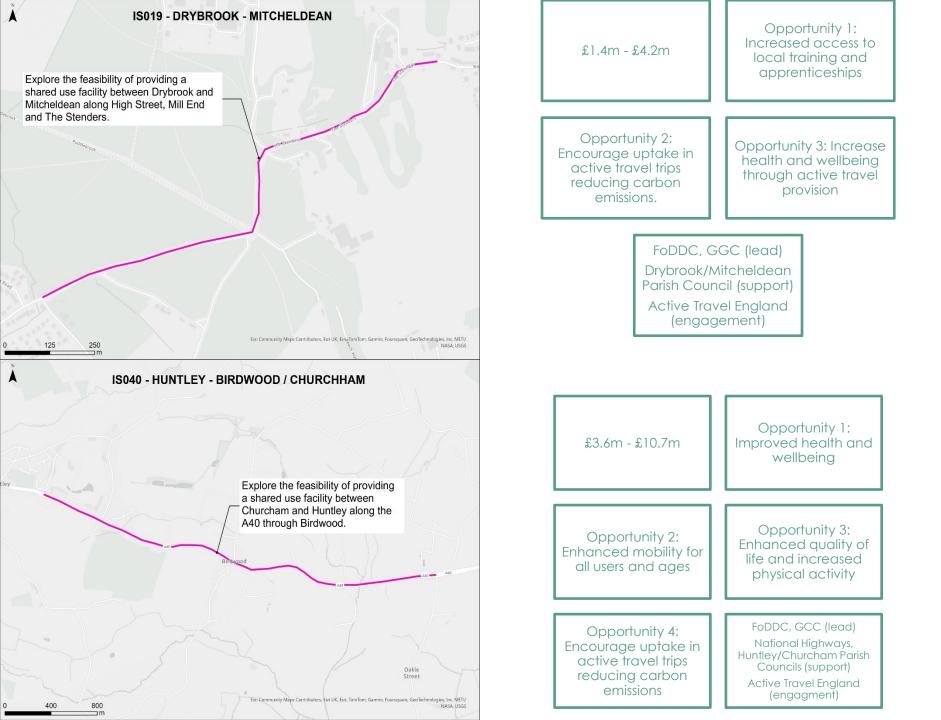


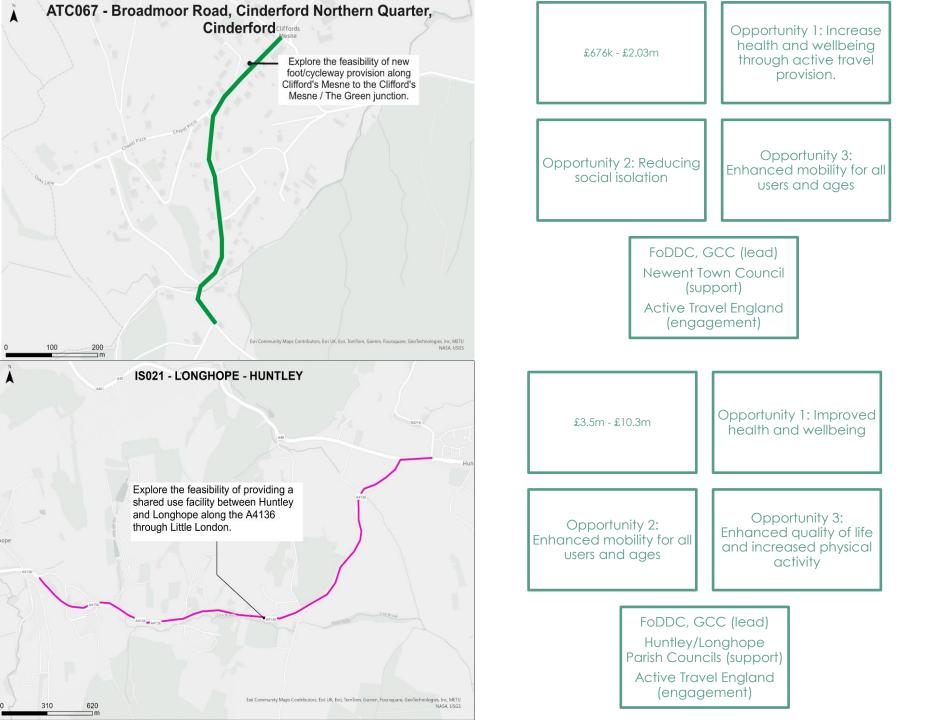


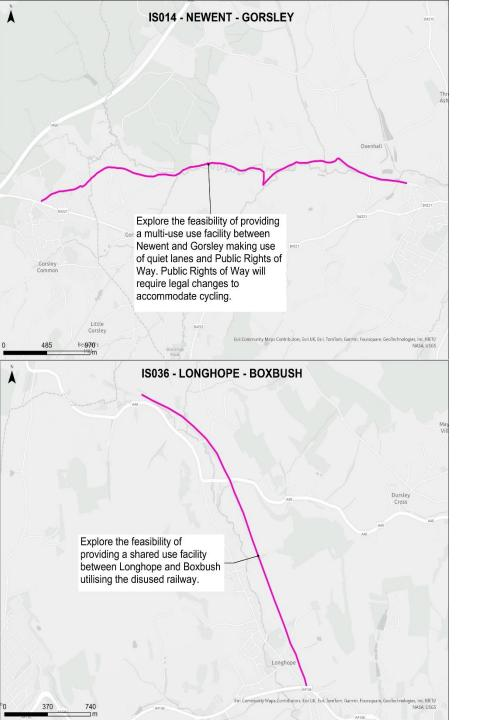




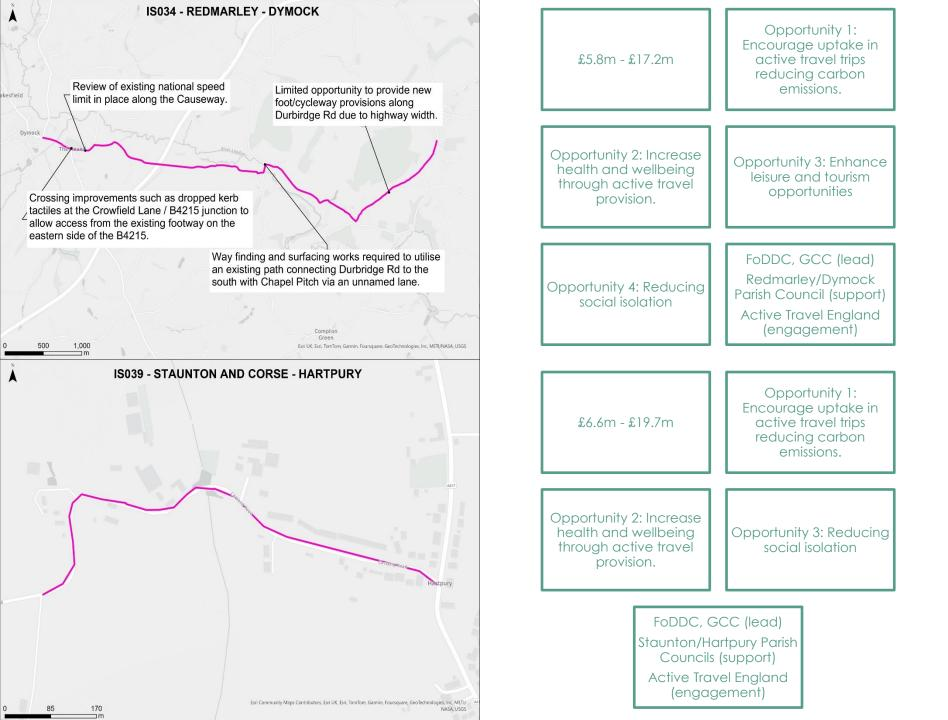


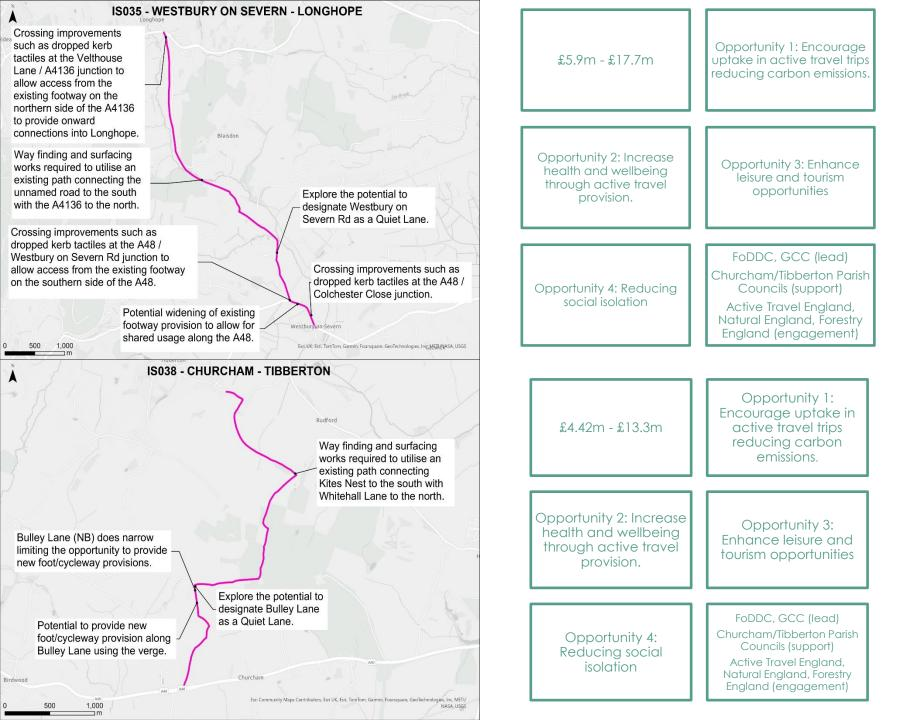












A IS027 - MA	Y HILL - CLIFFORDS - MESNE	£3m - £9.2m	Opportunity 1: Encourage uptake in active travel trips reducing carbon emissions.
	Way finding and surfacing works required to utilise an existing path	Opportunity 2: Increase health and wellbeing through active travel provision.	Opportunity 3: Enhance leisure and tourism opportunities
Limited opportunity to provide new foot/cycleway provisions along Folly Lane due to highway width.	May Hill Willagen Community Maps Contributors, Esri UK, Esri, TomTorn, Gamin, Foursquare, GeoTechnologies, Inc. METV MASA, USSSiscio	Opportunity 4: Reducing social isolation	FoDDC, GCC (lead) Newent Town Council, Longhope Parish Council (support) Active Travel England, Natural England, Forestry England (engagement)

0

\_\_m