# Potential Geographies for a Biosphere Reserve around the Forest of Dean




# **UNESCO** Biosphere Network



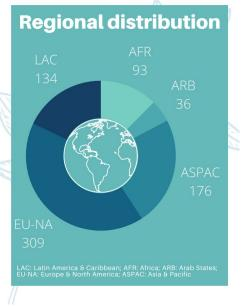
The World Network of Biosphere Reserves | 2023-2024











#### **UNESCO Biosphere Mission:**

"Promoting innovative approaches to economic development that are socially and culturally appropriate and environmentally sustainable."





# What is a UNESCO Biosphere Reserve

- A Biosphere Reserve is designated by UNESCO at the request of member states to be part of the worldwide network of sites under the Man and Biosphere intergovernmental science programme.
- They are an international accolade for an area that seeks "provide a better future by linking people and nature now".
- Seeking and demonstrating solutions as a beacon to the wider world



#### What it is not

- Not a restriction imposed from the UN or from UK Government
- Not a statutory protection measure

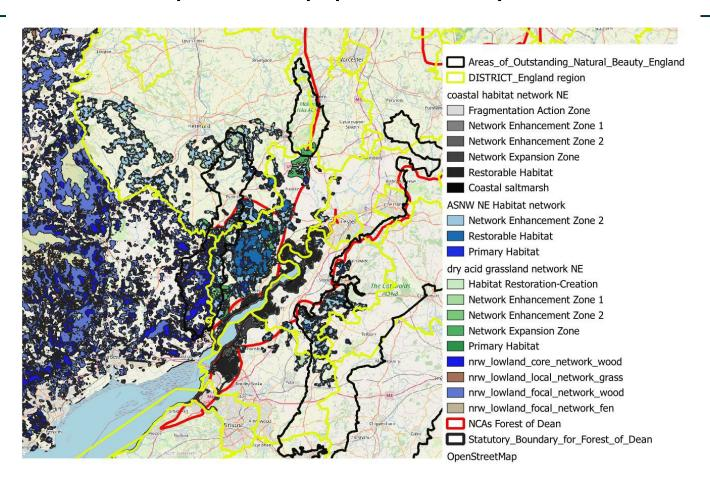


# Why a Biosphere Reserve For the Forest of Dean

- There are benefits that the area can use to further its efforts in sustainable development including sustainable economies
  - ONS report suggested a cost benefit ratio of 1:3.9 based on woodlands alone
  - Other economic reports for other Biosphere Reserves indicate a 1:7 ratio
- Celebrate and enhance the environmental assets you have
- Provides a strong framework and partnership to address climate and biodiversity crises
- Use the opportunity to be an internationally significant area to draw down funding from a range of programmes
- There is broad community support for the designation
- The area deserves the recognition



# A big natural capital opportunity in the district





# Functions of a Biosphere Reserve

- Conservation (of ecosystems, habitats, species and genes)
- Development (i.e. sustainable development or use of the area)
- Logistics (research, training and knowledge sharing)




# Black Forest, Germany





# Black Forest Objectives





# Biosphere Reserve Zonation





# What existing designations make the zones?

- Core area
  - SAC, SSSI
- Buffer
  - Statutory Forest of Dean
  - National Landscape
  - SSSI/SAC
  - Flood risk zones
  - SSSI buffer/consultation zones
- Transition Area
  - Based on what is recognisable and relevant to the communities in the area around the environmental assets

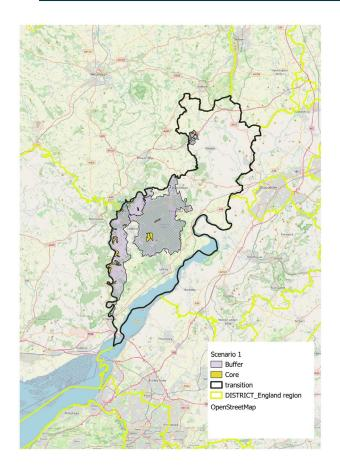


# Scenarios tested for various boundary options

- Forest of Dean District Boundary (deemed as minimum desirable through consultation with FODD) (Scenario 1)
- Forest of Dean District, plus the Wye Valley AONB (including or excluding the areas within Wales) (Scenario 2)
- Expanded area including upper Severn Estuary and floodplain (Scenario 3)

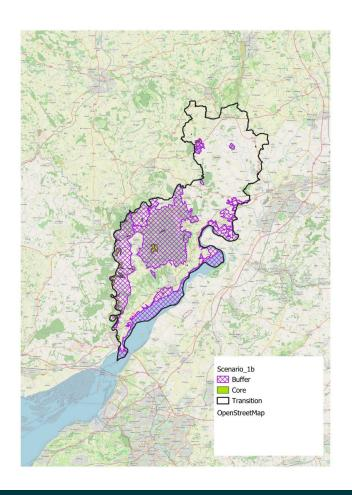


# Forest of Dean District Only





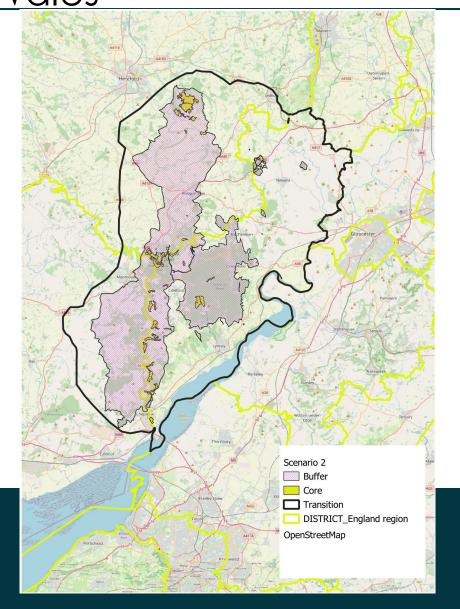






Forest of Dean with Wye Valley National Landscape extending into Wales

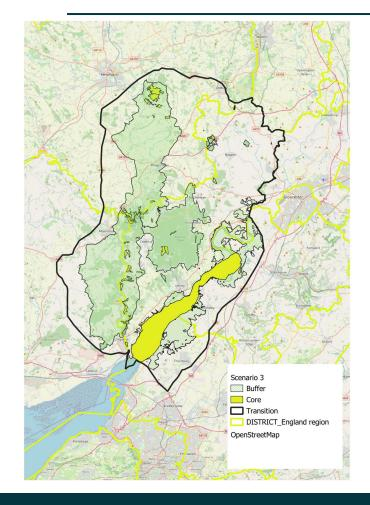






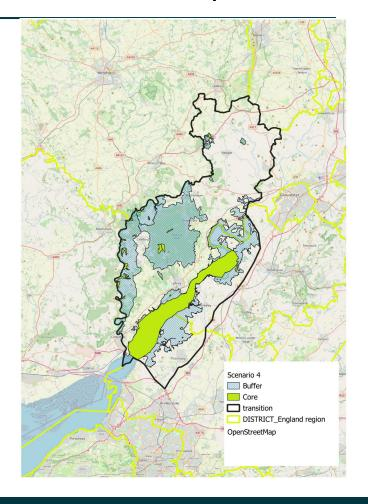


#### Forest of Dean, Wye valley and Upper Severn Estuary



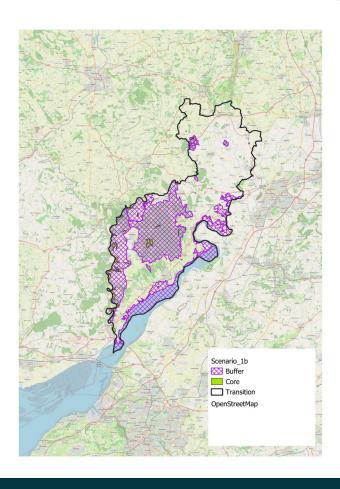








#### Recommendation: District-wide Biosphere Reserve



- Relatively simple to administer.
- Embraces all the assets in the district
- Relates well to the local identity across the district
- Follows the Foresters' Forest Project
- Supports the local plan and growth initiatives



# Next steps

- Start to engage the community in the design of the biosphere reserve.
- Co-creation and design are important
  - Communication strategy using terminology that is understood and unambiguous
  - Review the core areas and opportunities for communities to feel connected
  - Develop some case studies of how the designation can support the local plan and improve the economy, and some key sites.
  - Engage with neighbouring authorities and the Wye Valley NL.
- Employ a person(s) within the authority to lead to retain ownership of the process
- Register intentions with the National UNESCO MaB committee to operate under the status of a Candidate Biosphere Reserve.
- Establish a proto-steering committee



# Thank you

Andrew.bell@devon.gov.uk

